# // County Cavan Town and Village Revitalisation Plans **REVITALISATION PLANS**

Prepared for County Cavan 26<sup>th</sup> September 2018 - Issue 02 FINAL

# BUTLERSBRIDGE



**Comhairle Contae an Chabháin** Cavan County Council



C

 $\bigcirc$ 

С





#### **CLIENT** *Cavan County Council*

**CONSULTANT TEAM** *Tyréns UK Limited and Gaffney and Cullivan Architects* 

TYRÉNS CONTACT Anna Reiter Hello@tyrens-uk.com T +44 (0)207 250 7666 GCAL CONTACT David Cullivan dcullivan@gcal.ie T +353 49 4331469

#### DOCUMENT DETAILS

Project Number0173Project NameCounty Cavan Town and Village Revitalisation PlansDocument Number0120-REP-03-17PathL:\03 Projects\0173 County Cavan Revitalisation Plans\03 Tyréns documents\02 Design\02 inDesign\04 Stage iii\03 Reports\17\_ButlersbridgeDate26/09/2018AuthorsMary-Jane Wood, Stephen Pearcy, Emmanuelle Emmel, Ruaraidh Horton<br/>David Cullivan, Aine Finlay, Shane McCann, Zuzanna Steen, Iana Klekotko

lssue	Date	Status	Author	Checked	Approved
01	18/07/2018	Draft	M Wood S Pearcy E Emmel	M Wood	A Reiter
02	26/09/2018	Final	M Wood R Horton	M Wood	A Reiter





# CONTENTS...

- **4 PROJECT OVERVIEW**
- **5 INTRODUCTION**

## **7 SECTION A - COUNTY WIDE AND TOWN SPECIFIC PROPOSALS**

### 8 County Wide Proposals

- Standard Upgrades 8
- Standard Plus Upgrades 10
- Premium Upgrades 11
- 12 Town Specific Proposals
- Standard Plus Upgrades 12
- Premium Upgrades 12

## **15 SECTION B - BUTLERSBRIDGE PROPOSALS**

16 Proposal Maps

24

- County Wide Proposals 18
  - Butlersbridge Specific Proposals

**31 SECTION C - SUMMARY** 32 Summary

## **35 SECTION D - CONSULTATION FINDINGS**

**36** Consultation Findings

ITAL



# **PROJECT OVERVIEW**

Cavan County Council has taken the lead in developing Town and Village Revitalisation Plans for 20 Towns and Villages across the County.

These plans have been developed in recognition of the importance of supporting and developing the physical and social fabric of these towns. The objective is to enhance our Towns and Villages as more attractive places to live and to work.

The plans are ambitious and will act as blueprints for the development and enhancement of our Towns and Villages over the next ten to fifteen years.

An integral part of the success of these plans will be the role that communities within the towns and villages take in leading out in their implementation in conjunction with Cavan County Council and other relevant bodies. Identification of a broad range of projects within the plans will enable communities to easily prioritise and develop project applications.

#### 1. The Context for County Cavan Towns and Villages

Towns and villages play a key role in terms of serving the economic, social, cultural and community needs of the people and their hinterland. However, many towns and villages throughout Ireland are experiencing huge changes in terms of their commercial, aesthetic and cultural landscape. Provincial towns and especially provincial villages are under serious threat from the polarising effect of the larger city economies.

County Cavan is no exception to these changes. But while it shares the generic planning challenges that most provincial towns face such as out-of-town retail and residential development leading to dereliction of established town centres, Cavan County has also some very specific characteristics and needs. In particular South East Cavan due its proximity to the Greater Dublin Area has seen significant rise in population resulting in significant commuter numbers in some of the towns. In contrast parts of West Cavan, nested within pristine landscapes but in remote locations are suffering from population decline. County Cavan also faces challenges on account of its proximity to the border with Northern Ireland.

Within this context, as both the towns and villages experience huge changes across County Cavan, there is a greater importance placed on developing places that will be resilient and sustainable in the years and decades to come. In this context, County Cavan Council aim to harness local community and entrepreneurial spirit, in order to develop Revitalisation Plans for the towns and villages of Cavan.

#### 2. Project Purpose and Outcomes

In September 2017, Tyréns UK and GCAL were commissioned by County Cavan Council to undertake the Town and Villages Revitalisation Plans project. The project will complement studies already undertaken by County Cavan and local Councils aimed at securing the long-term future of Cavan's towns.

The project encompasses the revitalisation of the following 20 towns and villages:

Cavan Town	•	Kingscourt	•	Ballyhaise	•	Swanlinbar
Virginia	•	Belturbet	•	Shercock	•	Butlersbridge
Bailieborough	•	Mullagh	•	Killeshandra	•	Blacklion
Ballyjamesduff	•	Ballyconnell	•	Arva	•	Lough Gowna
Cootehill		Ballinagh		Kilnaleck		Dowra

The purpose of this study is to prepare plans showcasing how improvements can enhance the town as an attractive place in which to live, play, work, and visit. The Revitalisation Plans will seek to enhance and improve town and village functions both on a day to day basis, while also seeking to improve the long term socio economic, cultural and environmental benefits for residents, businesses, communities and visitors.

The outcomes of the Revitalisation Plans are three-fold - to deliver successful strategies across spatial development, economic development and community development. The project will seek to ensure that the design of these town and village plans recognises the diversity that exists in the County of Cavan and will tailor each plan for the site specifics of each settlement.

#### 3. Project Structure

The project has been structured as follows:

#### STAGE 1 - BASELINE

- · Review of background material, reports, studies and strategies
- · 'What makes Cavan Cavan' engagement campaign
- · County wide analysis
- · Review of consultation findings

#### **STAGE 2 - REVITALISATION PLANS**

- · Individual Town and Village Revitalisation Plans
- . Consultation workshops

#### 4. Objectives and Role of this Report

This report is one of a sequence of twenty reports providing a final summary of the proposals and proposals prepared as part of the County Cavan Towns and Villages Revitalisation project. This report is the final revitalisation report for Butlersbridge (town 17 of 20).

The report sets out a series of proposals focusing on spatial, economic and community development, establishing recommendations for implementation timescales. The proposals are action-based and spatially focused and provide an urban design and public realm framework to inform local planning policy and future development and/or regeneration proposals, covering place-making, open space, transport, parking, heritage, iconic features and vistas, natural environment etc.

The report also compiles findings from the community engagement. The current design for Butlersbridge is the result of a collaborative process with County Cavan Council, citizens, stakeholders and neighbours groups.

#### 5. Project Deliverables

The following reports have been or will be delivered as part of County Cavan Town and Village Revitalisation Plans project documentation:

STAGE 1 - BASELINE

**STAGE 2 - REVITALISATION PLANS** · Draft and Final Individual Town and Village Revitalisation Plans

#### 6. Project Programme

The early stages of the project - October 2017 to January 2018 - were dedicated to understanding the towns and villages context. During this period community engagement events were carried out as part of the 'What makes Cavan - Cavan' campaign.

Following this stage, from January to early February 2018, a County Wide Strategy has been prepared establishing a shared vision for County Cavan's towns and villages, identifying unique selling points, focus areas and themes for the Revitalisation Plans.

From February to May 2018, Revitalisation Plans have been prepared for each individual town. These plans have been supported by a series of workshops with the community.

#### 7. The Tyréns and Gaffney & Cullivan Architects Approach

The GCAL and Tyréns team bring global thinking and local knowledge to the project. GCAL as Lead Architect bring expertise, extensive experience and considerable local knowledge of County Cavan. The practice specialises in built heritage which leads to proactive conservation architecture and renewal. Tyréns is a European multidisciplinary masterplanning, urban development and sustainable infrastructure consulting firm specialised in community and regional planning. The combination of Tyréns international experience coupled with GCAL's wealth of more local knowledge brings a unique perspective to the project.

Disciplines inputting to the project include urban design and planning, landscape architecture, transport and community capacity building. Working with the council's team, Tyréns and GCAL approach centre around people, their needs, their habits and their vision to inform the design of urban space. Tyréns and GCAL's goal is to activate factors that allow towns and villages to flourish as attractive places in which to live, work and socialise in.

 Draft and Final Baseline Report - Site Analysis including SWOT analysis of each town and village and a County Wide analysis

# INTRODUCTION

This report details the proposals aimed at revitalising Butlersbridge. It is structured in the following way:

#### Section A - County Wide and Town Specific Proposals

Section A of the report identifies and describes proposals that are recommended to be implemented both county wide and on a town-by-town specific basis.

The section begins by presenting County Wide Proposals (referenced as CWP) that are recommended to be rolled out in each town across County Cavan. The report continues to outline a series of potential Town Specific Proposals (referenced as SP) that are recommended to be implemented in specific towns and villages across County Cavan only. The town specific proposals will be relevant to only some of the towns, and will be explored with further clarity in each report.

Each proposal is also associated with a suggested priority rating and predicted cost. This assumption is based on findings from consultations and feedback from members of the public. Both ratings are represented alongside each proposal with the following icons:

#### Priority rating:



€€ Standard Plus Upgrade €25,000 - €100,000

€€€ Premium Upgrade €100,000 +

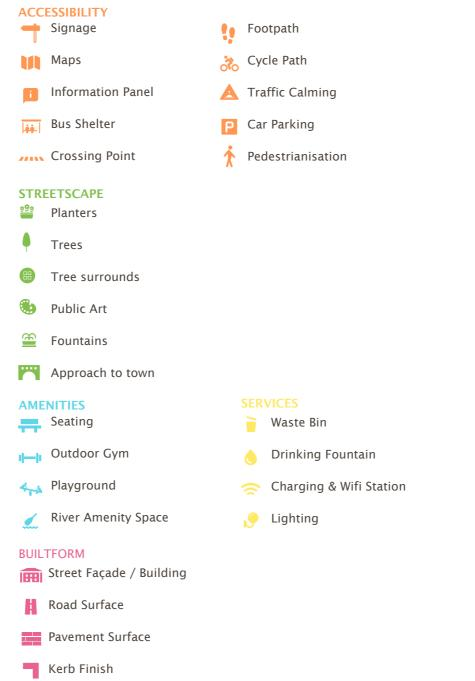
#### Section B - Butlersbridge Proposals

Following from this, the report outlines the proposals identified for Butlersbridge. Firstly, a map is used to illustrate the location of both the County Wide Proposals (CWP) and Butlersbridge Specific Proposals (BSP). On the map, each proposal encompasses a series of physical elements such as waste bins, lighting and seating etc. These items are identified by icons. These items are colour coded in reference to the key themes used in the Stage 1 framework to illustrate the challenges and opportunities affecting County Cavan's towns and villages. The themes are as follows;

1. Accessibility

- 2. Streetscape
- 3. Amenities and Services
- 4. Builtform
- 5. Initiatives and Events

Proposed themes and their associated icons are as follows;



Flexible Pavilion

#### Section C - Summary

In Section B, a table summarises all the proposals for Cavan and presents estimated costs and phasing.

#### Section D - Consultation Findings

Section D.

٠.

Following the summary map, each proposal for Butlersbridge is detailed with supporting text, existing and proposed imagery or graphics.

A first draft of the proposals presented in this report has been subject to a public consultation which led to the revised and final suggestions of this final report. A summary of the process and findings of the public consultation can be found in



# SECTION A - COUNTY WIDE AND TOWN SPECIFIC PROPOSALS



# **COUNTY WIDE PROPOSALS**

This section outlines recommended proposals to roll out in all 20 towns and villages across County Cavan. Proposals have been categorised into 'Standard', 'Standard Plus' and 'Premium' upgrades.

Many of the proposals suggested within these reports are recommended to be implemented in all of the 20 towns and villages involved in this study. It is important to consider these County Wide proposals at the scale of the county in order to create an integrated and seamless strategy, whereby items such as street furniture and wayfinding are uniform across multiple locations. Not only is this a cost and implementation benefit, but it will also strengthen the visual identity of Cavan as a County, to residents and visitors alike.

Proposals have been categorised as 'Standard', 'Standard Plus' and 'Premium' upgrades based on cost, together with an indicative priority rating for their implementation.

County Wide (CWP) 'Standard Upgrades' have been identified as:

CWP1 Public Seating CWP2 Waste and Recycle Bins **CWP3** Planting CWP4 Information Signs with Wifi/Charging Point CWP5 Paving

County Wide (CWP) 'Standard Plus Upgrades' have been identified as:

CWP6 Approach Signage CWP7 Murals and Public Art **CWP8** Electric Vehicle Charging Point **CWP9 Walking Routes** 

County Wide (CWP) 'Premium Upgrades' have been identified as:

CWP10 Facade Painting

## Standard Upgrades 🛞

### **CWP1** Public Seating

The first County Wide proposal is to provide upgraded and additional public seating throughout the towns. The design could incorporate the town's local history or natural assets by integrating the seat with an art installation, or simply repainting any existing public seating with vibrant imagery. The benches should be of a natural aesthetic (e.g. wood) and of a relatively traditional appearance in order to fit the local character of the area.

Seating could include benches and chairs that would allow people to rest and enjoy the public spaces. The seating should ideally be sourced from a local (County Cavan) carpenter(s) or furniture manufacturer(s) and therefore hopefully made from locally (and/or nationally) sourced materials. This will give the dual benefit for generating local employment/boosting the local economy and having a lower carbon footprint than importing from overseas. As a longer term option, introduce smart seating to key central spaces with integrated wifi, charging and information points.

## **CWP2 Waste and Recycle Bins**

Waste bins should also be sourced and fabricated locally. They should be made of natural materials where possible, and should aesthetically fit the local character of the area.

The bins should be secure to prevent theft and should have small openings to prevent people from using them to put their household waste in. Recycling bins should be implemented where possible without proposing bulky and invasive bins.



TL: Sensitive and informative design, Brecon Beacons TM: Smart bench with charging, data collection and wifi hot spot *B* and TR: Benches painted by the local community



T: Modern waste bins

B: Underground recycling bins

#### **CWP3 Planting**

In order to enhance the visual experience for both residents and visitors, a planting strategy should be implemented across all towns. Planting in the towns and villages could be landscaped using locally sourced stone to create a natural and local character. This character would also reference the topographical landscape of County Cavan. Planters could also be sourced and made locally using timber. They could also include built in planting elements, which could feature a diverse range of seasonal plants that can be enjoyed all year round.

Trees should be added throughout the town/village centres as they provide innumerable benefits to both the environment and residents. A good diversity of tree species should be used in order to create lush vegetation with a healthy flora environment. The introduction of tree surrounds double up as seating, and can be an easy way to create attractive landscaping to the urban environment. Permeable paving can also be used to allow the trees to capture run-off through the design of SUDS.





- *TL: Trees and seating create event and interaction spaces, Tullamore* TR: Property owners encouraged to use hanging baskets, Cornwall
- BL: Trees along the street
- BR: Tree surrounds, also acting as seating

#### **CWP4 Information Signs with Wifi/Charging Point**

A well conceived signage strategy featuring a combination of signs, maps and information panels is important to effectively inform both residents and visitors, and will create a legible and identifiable town centre. In addition to this basic wayfinding function, good signage will enhance the character of the town, reinforce the hierarchy of spaces and contribute to the streetscape aesthetics.

Design standards should be established and replicated across all signs to ensure they are consistent and complementary. Use materials that fit the character of the town, for example locally sourced timber, which is high in quality, durable and easy to maintain.

All towns across Cavan should feature a principal map with text indicating current location, landmarks, features, routes and other amenities. This principal map should be located on the main public square or similar high pedestrian traffic areas.

Public information panels provide users with more detailed information about their surroundings by explaining the significance of a specific feature or space. Information panels could be interactive or tactile to add interest and encourage use. The information signs could be integrated with wifi and/or charging points for mobile phones. Lighting poles, bus shelters, kiosks and benches can also be used to offer digital services and should be solar powered where possible.



TL and BR: Information Map TM: Information Panel at a key landmark TR: Information sign at a key location BL: Interactive Information Panel





L: Pavement of the main street of a small town, with a landscaped buffer zone *R*: Location and width of footpath zones as described above.

### **CWP5** Paving

Footpaths are a fundamental and necessary investment for all towns across the county. Often the main streets support high levels of vehicular traffic, and therefore pedestrian access and safety should be a priority. Well designed and maintained pavements encourage walking by making it safer and more attractive, but also support socialising and generate active streetscapes. Pavements should be provided on all urban streets, be accessible to all users and be uncluttered of unnecessary furniture. Pavement surfaces and kerbs should make use of locally sourced natural stone where possible.

- sense of safety for pedestrians.

Good quality footpaths should feature in the following zones:

Buffer Zone (A) - should be of appropriate scale and delineated by vertical or horizontal separation - trees, kerb extension etc. - from traffic to foster a

Street Furniture Zone (B) - sits adjacent to the buffer zone and is where street furniture and amenities should be located and aligned.

Clear Path (C) - is the primary, dedicated and accessible pathway that runs parallel to the street. It should be at least 1.8-2.4 m wide to ensure that two people using wheelchairs can pass each other. It must be free of fixed objects and deformities that would make it inaccessible.

Frontage Zone (D) - is at the edge between the clear path and buildings and should focus on how to make both attractive.

# Standard Plus Upgrades 🛞 🕄

### **CWP6** Approach Signage

The various approaches to towns are critical to creating a strong and welcoming sense of arrival. Furthermore, as all towns and villages within County Cavan are located in rural areas with scenic views of the countryside, the approaches are sensitive spaces that can either support or be detrimental to the integration of the town into its surroundings. These approaches also signify a threshold, whereby the streets become less car oriented, more pedestrian and cycle focused in the town centre.

Bespoke signage should be introduced at the approach to the county itself and to each town and village. Signs should illustrate the location within the county, and could provide additional information such as population and an interesting unique fact. Towns should encourage the design of colourful planting and landscaping to the surrounds of the new signs to further enhance the arrival experience. An effort should be made to limit billboards.

#### **CWP7 Murals and Public Art**

Public art is the most effective way to promote a town or village's individual character. Tourism will be encouraged furthermore through the marketing of local culture and art through social media platforms and the internet.

Various types of public art should be considered as part of an overarching strategy for each town and village. Ideas include; creative structures and pavilions, sculptures and street art, which should be designed for key public spaces.

There is existing public art in the form of street art and mural paintings across many of the towns and villages including Ballinagh, Swanlinbar and Kilnaleck.

## **CWP8 Electric Vehicle Charging Point**

To encourage behavioural changes towards using more sustainable transport solutions, additional electric car charging stations should be provided across the county. These should be located at convenient and central locations to strengthen the benefits of having an electric car. Stations could be incorporated into lighting poles to avoid cluttering the streetscape with additional items.



TL: Proposed design of approach signage for County Cavan towns TR and B: Welcome sign enhanced with colourful planting

T and BL: Example of murals referencing the local heritage of the town and created by the local community BR: Existing street art in Ballinagh

E-car charging station



#### **CWP9 Walking Routes**

Each town should have a variety of walking trails in order to encourage residents and visitors to explore the built, natural and tourism assets as part of well signed routes. Trails could also include information panels at specific points of interest along the way.

## 

#### **CWP10 Façade Painting**

Well maintained and aesthetically pleasant street facades account for creating a welcoming and vibrant atmosphere in towns, and can also add to the character of the streetscape. This can be achieved through the implementation of a façade painting scheme, improvements to shopfronts and building frontages, or the commissioning of artwork murals, lighting schemes etc. Special treatment should be given to historic buildings that provide a special architectural, cultural or heritage value to the townscape. Landmark buildings that strengthen the identity of a town should also be well maintained and presented within the streetscape. Derelict sites should also be addressed, as they are often key spaces which could add to the character and experience of a town. Such schemes can be phased, by prioritising proposals at key locations, at entrances to town, at key nodes, and at areas around public spaces. Acting as a catalyst for future improvements, the upgrading of key sites and buildings will create maximum impact and encourage incremental changes across other parts of town.



Variety of sign design along countryside walks

Recent painting scheme in Mullagh

•
•.
•.
•
•

# **TOWN SPECIFIC PROPOSALS**

This section outlines some possible proposals that will be specific to the towns across County Cavan. As within the County Wide section, proposals have been categorised into 'Standard', 'Standard Plus' and 'Premium' upgrades.

N.B: these proposals hold no priority rating as they are location specific. Priority ratings are summarised on page 32.

## Standard Plus Upgrades E

### **SP1 Street Redesign**

Given that many of the 20 towns and villages are located along regional and local roads, through-traffic and parking are major issues experienced throughout County Cavan. These towns suffer from huge volumes of cars and industrial sized vehicles traveling along the main street. This makes for an unfriendly and dangerous pedestrian and cycle environment, that is often worsened by a lack of crossing points, narrow and damaged pavements.

Key street sections should be redesigned to create 'complete streets' that are safe and to be enjoyed by all users. Proposals could include new crossing points and refuge islands, cycle paths and associated facilities, high quality intersection surface treatment, contemporary lighting and street furniture that reflects the character of the area, shared surfaces where appropriate, traffic calming features and parking control measures. Road surfaces should be renewed when necessary to make streets both safer and more aesthetically pleasant. In particular, the use of different materials could reduce the reliance on road markings.

### **SP2 Car Parking**

Generally there is a good provision of parking across most towns and villages in Cavan. However many car parks and on-street parking could benefit from a redesign and/or realignment, enhanced with the introduction of landscaping, lighting and furniture.

Designated parking spaces for car users with disabilities should also be provided in every town and village across the County. These should be located next to key amenities with dropped kerbs to allow easy wheelchair access. Poorly designed disabled parking should be avoided: bays should not be fitted into leftover space but should instead be purposely designed from the start as part of a holistic strategy.

# Premium Upgrades © © ©

### **SP3 Public Space**

Improvements to existing the creation of new public spaces can activate and bring key amenities to previously lifeless towns. Plazas, squares and urban parks should be transformed into multi-use destinations, supporting a variety of civic and community uses including markets, events, seasonal programming etc. Public spaces are also spaces to rest, meet, interact and play, and should therefore incorporate seating, informal play items, canopies, landscaping and water features. The creation of new public spaces in the existing urban fabric can take advantage of building setbacks or wide roads. Community involvement in the cocreation of public spaces should be encouraged, as a way to foster a community's sense of pride and shared ownership of the town.

Public spaces could integrate flexible pavilions, which could trigger various uses and activities including pop up food stalls, amphitheatres for mini-concerts, performances, meetings, spaces to host yoga, cooking or meditation courses, offer of local services etc. Pavilions could also be made bookable by the local community in order to organise and host their own events. The design of pop up and transportable structures would also enable usage across multiple locations.





TL: Use of differentiated paving to strengthen the visibility of the crossing TM: Cycle physically separated from traffic on the main street BL: Shared surface

*R*: *Example of context sensitive lighting solution* 









TL: Temporary activation of the public space TR: Pavilion dedicated to the discovery of urban gardening in Aarhus, Denmark B: Leyteire urban garden

BL: Disabled parking bay and sign, Ireland BR: Efficient car park layout with clear pedestrian routes and furniture.



TL: Successful town centre car parking integrated with a landscaping scheme

TR: The use of multiple surface materials to add texture and visual interest.

#### **SP4** Pedestrianisation

In the larger towns of the county, such as Cavan Town or Bailieborough, the pedestrianisation of some streets could be explored. Pedestrianisation can activate streets for new uses, foster interaction and encourage pedestrian movement. Overall, it makes the street more active, safer and healthier. It can also boost the local economy by generating higher footfall levels in retail areas.

In order for the concept of a shared or pedestrianised street to be well received locally, the proposal could be phased over time through small incremental measures. This could begin with pavement extensions, the creation of a shared street, the reduction of carriageways to single lane, the licensing of outdoor seating for cafés and pubs. Similarly, a short section of the road can be redesigned with space for a cycle track, large planters, trees, seating spaces and terraces. The community can also be encouraged to reinvent the public realm through the flexible and temporary programming of streets, such as events, street parties, markets, play streets, open streets, pedestrianisation one day a week etc.

These proposals will demonstrate the diverse ways in which a street may be utilised and may lead over time to more permanent transformations of the rightof-way.

#### SP5 Outdoor Gym and Playground

Playgrounds and outdoor gyms can inspire people to engage in healthy, active and outdoor lifestyles. They also serve as spaces to meet and socialise. To ensure high levels of use, they should be located near residential areas and be easily accessible by both pedestrian and cycle routes.

Playgrounds should be specifically designed for the space and context they sit in, and also make use of the available natural materials and planting. They should feature disabled friendly items and sensory rich equipment, encourage both ordered and informal play activities and support an assortment of games to appeal to different user groups. Such playgrounds should foster a sense of freedom, inspire creativity and boost the physical abilities of children.

Outdoor gyms provide public accessible places to train alone or in groups with numerous structures. Each gym should have its own character with an attractive design solution. The design should be versatile to allow users to develop their own exercises and for people of all fitness abilities to use and enjoy. In more rural areas, fitness trails could be a more appropriate solution.

## SP6 River and Lakeside Amenity Space

Those towns and villages located near a river or a lake should aim to create amenity areas by the water for leisure, sport and recreation. These would positively contribute towards quality of life by providing an opportunity for all residents and visitors to access good quality open space facilities year round.

The range of activities offered could include: horse riding, cycling, picnicking, competitions, festivals, bird watching, nature trails, photography, orienteering, climbing, camping, swimming, boating, canoeing etc. Light structures such as a shelter or pavilion can facilitate the provision of a food and beverage offer and could facilitate scheduling events such as concerts and competitions. Legible pedestrian links from the amenity space to the town centre should be developed in parallel.

The promotion of the amenity value of rivers and lakes should be coupled with a strong focus on ecology by ensuring that developments do not disproportionately impact on the landscape and natural areas. The appropriate location, sitting and design of proposed spaces will ensure that the natural resources which form the basis for recreation are protected and effectively managed.



T: A Parklet event - temporary pavement extension for amenity on parking spaces - and temporary street pedestrianisation, Hammersmith, London **B**: Pedestrian Street in Boulder



T: Playgrounds in Oberhausen, Germany and New-York, USA B: Outdoor gym in Brisbane and trim trail in Tom Ruana Park, Mayo, Ireland





T: Amenity space for walking, resting, fishing and sport in Lünen, Germany and Annecy, France B: River dedicated to swimming in Rostock, Germany

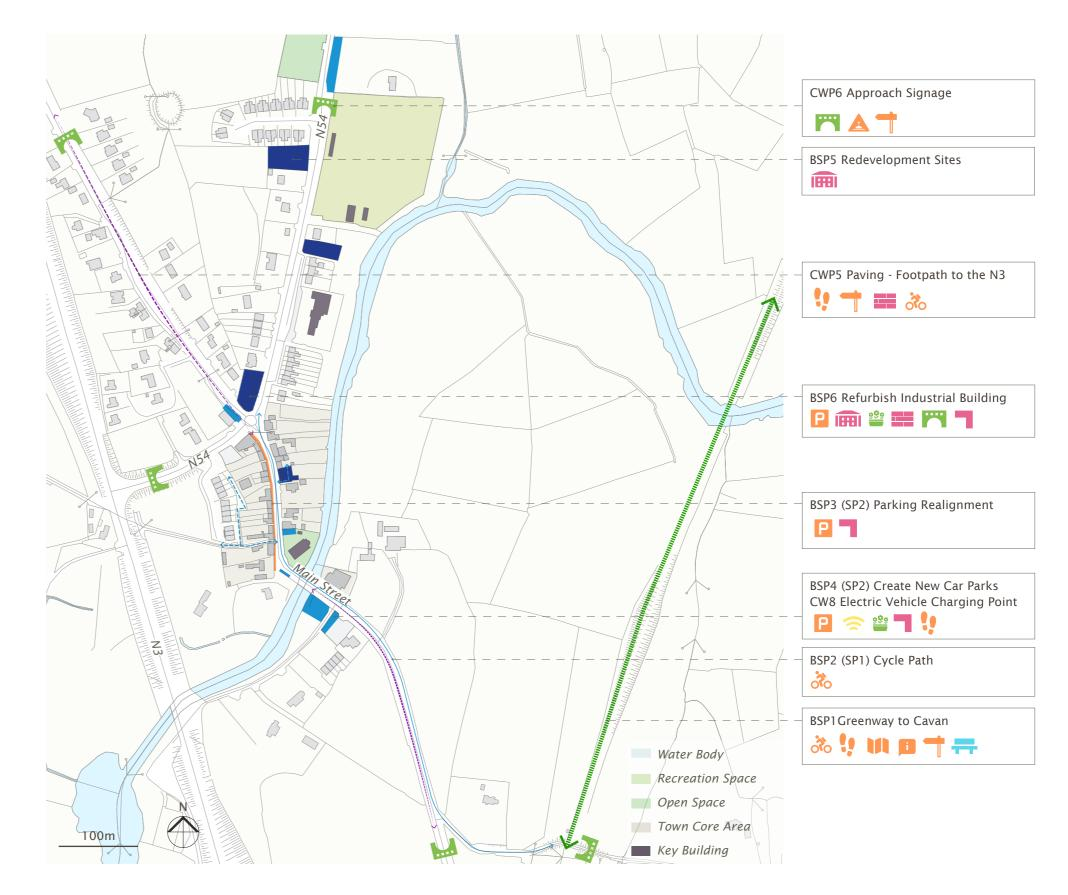




# **PROPOSAL MAPS**

This section outlines proposals recommended for Butlersbridge.

\* Please note: BSP - Butlersbridge Specific Proposal CWP - County Wide Proposal



N.B

CW1 Public Seating and CW2 Waste and Recycling Bins are to be located along key routes and at public spaces within the Town Core Area. Proposals relating to traffic, transport and parking alterations will be subject to a traffic audit and a detailed engineering design exercise.





In keeping with the county wide proposals, a key item to consider for introduction in Butlersbridge is public seating. There is currently no public seating available along key routes and in open spaces within the town centre. Additional provision would encourage pedestrian use and create a more active town centre.

As illustrated opposite, the bench design should be durable, and resistant to long term weathering. The seating should be securely fixed to the paving, and be made of local and traditional materials if possible. Benches should be minimal in design, and allow for multiple views by the user by not having a structural back. New seating should be introduced as a priority along main roads and at key open spaces within the Town Core Area as shown on the proposals map.



Butlersbridge - existing: a lack of provision of public seating.





*Proposed: above: durable public benches to be specified in multiple locations.* Below: curved seating to be implemented in parks and open spaces.

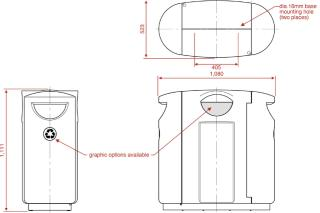
### € **CWP2 Waste and Recycle Bins**

In conjunction with the county wide proposals discussed previously in this report, new combined recycling and waste bins will be positioned within Butlersbridge and across other towns in Cavan. New bins should be introduced as a priority along main roads and at key open spaces within the Town Core Area as shown on the proposals map. Designed with small openings, this will discourage misuse of the bins.



Butlersbridge - existing: waste bins on Main Street - no allowance for recycling.





Proposed: Cast Ductile Iron litter bin with 3 compartments; litter and recycling.



In order to enhance the aesthetics of Butlersbridge, introduce trees, planters and hanging baskets. Areas to be prioritised are along Main Street, the N54 roundabout and potential car park redevelopment locations. Native and diverse plant species could be used to enhance biodiversity and attract wildlife. Trees and planting should be located as per indicated in the proposals map.

In conjunction with this, unclutter the public realm by the removal of unused urban furniture and upgrade derelict items such as waste bins. Alternatives to overhead cables could also be considered.



Butlersbridge - existing: a lack of trees and planting in the public space.



	4	1,200
	Γ	
1	Ē	
Ţ		
-	_	

*Proposed: durable wooden planters* 

#### € **CWP4** Information Signs with Wifi/Charging Point

As per the county wide guidance, run down or missing signage within Butlersbridge should be replaced with newly installed information signs for all users; pedestrians, cyclists and vehicle drivers.


The format, layout, colours, fonts and over all design should be in conjunction with signage found in all other towns within County Cavan. This should also include upgraded information panels which are clearly legible and provide information on the local area and events.



Butlersbridge - existing: potential location for information signage









The public realm in Butlersbridge is dominated by cars and has narrow footpaths in places, which does not encourage pedestrian usage. To alleviate this, consider the widening of pavements along Main Street to encourage pedestrian flow and create space for planting, seating and spill-out areas for retailers. Similarly, repair pavements where uneven or in disrepair, and consider upgrading their quality through the use of local materials such as limestone.

Create a pedestrian and cycle footpath from the town centre to the N3 along the Main Street, linking to key amenities such as the crèche and encouraging nonvehicular journeys to the village centre.





Butlersbridge - existing: narrow paving not well buffered from adjacent cars and traffic.

Proposed: use of local materials to create aesthetically pleasant and well designed pathways. Consider application of cobbles/textured grain to edges and thresholds.



The existing welcome signage on the approach roads to Butlersbridge is well designed with a traditional character but is too small to be clearly visible by visitors. In keeping with the county wide proposals, upgrade the current signage for the county wide design. Colourful planting could be added to the new signage. This should be implemented in conjunction with the introduction of traffic calming features on the N54 and Main Street approach roads to town to relieve high traffic speeds and improve safety levels.

On the N3, a panel showcasing the attractions available in town could be created to encourage drivers on the bypass to stop by Butlersbridge.



Butlersbridge - existing: the signage panel is too small and lacks colourful planting.



Proposed: use of county wide signage with local information and fact. (N.B information will be town specific in detailed design).



With increasing numbers of electrical vehicles being used, towns should ensure sufficient provision of electrical charging points. These should be located with close proximity to the town's retail street or close to key attractions. As per the proposals map, additional charging points should be located within the new car parks.



Butlersbridge - existing: no provision of e-car space along Main Street.



Proposed: provide additi spaces.



*Proposed: provide additional e-car charging points with designated parking* 



Create a 2.5 km walk around the town centre and surrounding countryside, allowing visitors to discover the key landmarks, views and natural assets of Butlersbridge. The route will connect to the proposed riverside amenity space. It is recommended that the walk features interpretative and interactive signage items.

Ŕ



Butlersbridge - existing: views over the river.



Proposed: markers along the walking route.

Proposed: Butlersbridge urban walking route

4





Consider the introduction of a painting scheme to incentivise owners to repaint degrading buildings with appropriate and complementing colour schemes. This, in conjunction with planting and paving improvements, will enhance the visual appearance of the town and contribute to reinstate Butlersbridge as a picturesque and charming Irish village by the river.



Butlersbridge - existing: key façades in need of refreshment.

Proposed: encourage property owners to paint their façades with a set colour palette to create a bright and uplifted town centre.

·.

# **Butlersbridge Specific Proposals (BSP)** €€€ BSP1 Greenway to Cavan

Study the feasibility of a cycling and walking greenway linking the town to Cavan via the old railway line. This could form part of a Hague Trail with Butlersbridge Church, Saint Patricks College, the buildings on Farnham Street, Killygarry Church etc. This would attract tourists to stay in the town and thus boost the local economy. Appropriate signage should be introduced in town to promote the greenway.

The greenway would also allow local children to cycle in a safe environment whilst they are currently prevented to do so on the existing road network.



Butlersbridge - existing: abandoned railway in Butlersbridge.



*Proposed: above: create a greenway for cyclists and walkers linking Butlersbridge* to Cavan and passing by a number of key landmarks in County Cavan.



To complement the creation of a greenway, consider introducing a cycle path from Butlersbridge to Ballyhaise crossing the town along Main Street. Whilst the greenway would be used mainly for recreational purposes, the cycle path could support commuters and trips between towns. Within the town centre, the cycle path could be designated by signage or pavement markings. Outside the town's boundary, create an exclusive path physically separated from vehicular traffic to offer a higher level of safety and appeal to a wider spectrum of the public.



Butlersbridge - existing: countryside road with low levels of traffic offering the opportunity to create a cycle path.

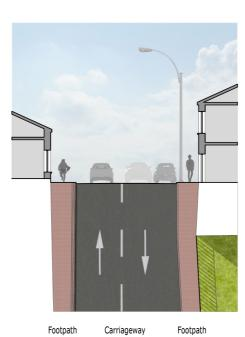


*Proposed: creation of a cycle path physically separated from the carriageway and* linking Butlersbridge to Ballyhaise.





To complement public realm improvements in Butlersbridge, consider the realignment of the parking on Main Street to one side of the street only. This would ease the traffic flow, enhance the streetscape and free space for pedestrians. At the junction between Main Street and the bridge and in front of Con J. Smith pub, parking should be removed for safety and will subsequently create valuable public spaces.



Proposed:

# Proposed: realign the pore realm improvements.

### € € ● BSP4 Create New Car Parks

To allow for the proposed reduction of on-street parking in Butlersbridge alternative parking locations should be identified. Consider the redesign of underused spaces into well landscaped car parks.

Explore the feasibility of parking to be located by the Church. There is room for approximately ten cars, with sensitive design, reinforced grass and subject to planning approval so as not to detract from the aesthetics of the Church. The existing railings could be removed to screen cars from the toilet block. Additionally, unused spaces by the graveyard and in front of the community centre could be converted into car parks. Additional space for car parking is currently proposed at the GAA pitch, along the N54. This would relieve problems created by invasive on-street parking and provide parking close to these key amenities.

Existing laneways could also be used to create visible and safe vehicular access to the backlands of Main Street and encourage residents to park away from the roadway. To complement the above measures, encourage any new development to accommodate off street parking.



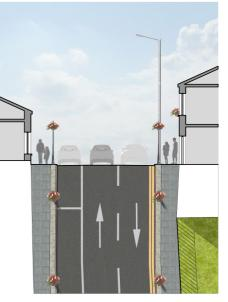
Butlersbridge - existing: parking layout on Main Street.

*Butlersbridge - existing: underused car park space in close proximity of key amenities.* 



*Proposed: transform underused spaces and backlands throughout Butlersbridge into landscaped car parks.* 





Footpath Parking Carriageway Footpath Proposed: realign the parking to one side of the street only to allow for public



To uplift and reactivate Butlersbridge as well as to retain its compact urban form, encourage the sensitive redevelopment of vacant sites and backlands. Retail, community and hospitality uses should be favoured to cater for a growing population and build upon the proximity to natural assets and Geopark. Any new development in town should provide off street parking opportunities for its users.



Butlersbridge - existing: vacant site in a valuable town centre location.



*Proposed: encourage sensitive redevelopment of derelict properties to protect the* local character of the town.

### **BSP6** Refurbish Industrial Building

In conjunction with the redevelopment of abandoned or vacant sites in Butlersbridge, consider improvements to the aesthetics and functioning of the industrial building located at the N54 and Main Street junction. Measures such as repainting the façade and roof in an appropriate colour, the redesign of the car park and loading bay layout for customers would improve the visual approach to the village at the northern end.







Proposed: encourage uplifting works on the building such as façade screening or painting and redesigned and landscaped frontage area.



In front of Con J. Smith pub, the footpath and public realm is lost due to inappropriate use of street furniture. Consider the removal of parking and street furniture to extend the pavement and free space for the creation of a small public square. Such a square should be furnished with seating, planting and a notice board highlighting key events and attractions in town. Consider also upgrading paving with distinctive, high quality and local materials.

Such a space would become a space to informally meet and interact in Butlersbridge and could also support small events. Located at the entrance to the town centre, it will showcase a positive image of the town.





Butlersbridge - existing: the public space by Con J. Smith is unavailable for pedestrians due to the dominance of parked car and street furniture.

Proposed: creation of a local public square for informal social and recreation uses.

### € € ● BSP8 Improve Water Pump Setting

The old water pump is an interesting historical asset in Butlersbridge but is not currently promoted as such. Using hard and soft landscaping, introducing seating and an information board giving details about the pump, the local history of the village and the Church opposite, the old water pump could be turned into a new focal point in town.



*Butlersbridge - existing: interesting old water pump lacking promotion and visibility.* 



*Proposed: introduce colourful planting and informative signage to uplift the setting of the old water pump and encourage visitors to stop by it.* 

	•
 ••••	

## €€€ BSP9 Enhance Riverside Walk

The river along Butlersbridge is a valuable asset for biodiversity, recreation and leisure. It is recommended to further develop the use of the riverside by creating an amenity space. Such a space should feature seating, play, water sports and angling facilities. The creation of a navigable route to other towns could also be considered. These facilities should be integrated back to the village centre through visible and safe connections.



Butlersbridge - existing: picturesque setting of the river in Butlersbridge.



*Proposed: creation of a recreation and biodiversity space by the riverside, allowing walking, play and exercise.* 



The large green space by the community centre should be improved to increase its uses. The space could be formalised into different sections such as a football pitch, a playground, an outdoor gym, an outdoor chess area, a landscaped seating space and a pavilion for events. This would provide a valuable space for leisure and recreation in close proximity to the town core and residential areas.

Safe pedestrians links from the park to the town centre should be ensured by the creation of a footpath as per the proposal CWP5.



Butlersbridge - existing: underused large open space.



Proposed: creation of a r groups.


Proposed: creation of a multi use park offering different activities for all age



To encourage public transport usage and reduce reliance on cars, consider the creation of a bus shelter on Main Street by the existing bus stop. To create a safe and attractive space, the bus stop and parallel parking bays should be delineated with appropriate markings. Planters and hanging baskets should be introduced to further enhance the aesthetics of the bus stop and the entrance to the village.



Butlersbridge - existing: unattractive and unsafe bus stop.



the town.





# **SUMMARY**

This table summarises the proposals for Butlersbridge and associated implementation timescales and costs.

	PROPOSAL	NOTES	PRIORITY RATING	COST RATING
		County Wide Pro	posals	
CWP1	Public Seating		Medium Priority	Standard Upgrade
CWP2	Waste and Recycle Bins		Medium Priority	Standard Upgrade
CWP3	Planting		Medium Priority	Standard Upgrade
CWP4	Information Signs with Wifi/Charging Point		Low Priority	Standard Upgrade
CWP5	Paving		Medium Priority	Standard Upgrade
CWP6	Approach Signage		Medium Priority	Standard Plus Upgrade
CWP8	Electric Vehicle Charging Point		Low Priority	Standard Plus Upgrade
CWP9	Walking Routes		High Priority	Standard Plus Upgrade
CWP10	Façade Painting		Medium Priority	Premium Upgrade
		Butlersbridge Specific	c Proposals	•
BSP1	Greenway to Cavan		Medium Priority	Premium Upgrade
BSP2	Cycle Path		Medium Priority	Standard Plus Upgrade



	PROPOSAL	NOTES	PRIORITY RATING	COST RATING
BSP3	Parking Realignment		Medium Priority	Standard Plus Upgrade
BSP4	Create New Car Parks		Medium Priority	Standard Plus Upgrade
BSP5	Redevelopment Sites		Medium Priority	Premium Upgrade
BSP6	Refurbish Industrial Building		Medium Priority	Premium Upgrade
BSP7	Activate Square		Medium Priority	Premium Upgrade
BSP8	Improve Water Pump Setting		Low Priority	Standard Plus Upgrade
BSP9	Enhance Riverside Walk		High Priority	Premium Upgrade
BSP10	Multi Use Park		Medium Priority	Premium Upgrade
BSP11	Provision of a Bus Shelter		Low Priority	Standard Upgrade

Cost rating:

Standard Upgrade: €0 - €25,000

Standard Plus Upgrade: €25,000 - €100,000

Premium Upgrade: €100,000 +

	÷.,
 •••••	 ·····







# **CONSULTATION FINDINGS**

# This section presents the summary of the findings of the public consultation.

A draft of the proposals presented in this report has been subject to a public consultation which led to the revised and final suggestions of the present report. The proposals were presented and members of the public were invited to provide feedback as to which proposal they thought would be most likely to improve Butlersbridge, and which they thought were least likely to improve the town.

The findings are illustrated opposite.

Additional suggestions provided by the public were to introduce dog fowling deterrents in town. These suggestions will be considered and incorporated as part of any formal proposals going forward.

// Enhance Riverside	Walk	
// Urban Walking Rou	ute	
0	1	2
L	Number of responses	

#### PROPOSALS MOST LIKELY TO IMPROVE BUTLERSBRIDGE

0173-REP-03-17 County Cavan Town and Village Revitalisation Plans // Butlersbridge Revitalisation Plan // Issue 02 // 26.09.2018 // Tyréns


Courthouse Farnham Street Cavan Ireland

T 049 437 8300 info@cavancoco.ie

Carvan Carvan Combairde Contrae an Chabháiri Cavan County Council White Collar Factory 1 Old Street Yard London EC1Y 8AF

T +44 (0) 20 7250 7666 hello@tyrens-uk.com

www.tyrens-uk.com www.tyrens.se/en

0 in 🎔

1 Famham St Cavan Co Cavan Ireland

T +353 49 4331469 gaffneyandcullivan@eircom.net



7 Clonard house Navan Co Meath Ireland