



Cavan

Comhairle Contae an Chabháin Cavan County Council

...Ballyconnell

# County Cavan Catchment Profile Key Data for Enterprise Strategy



Spatial Insight solutions

## **About this Report**

- Each profile provides detailed information and indicators on a series of themes such as demographics, industry, housing and transport. Browse through the profile to get a better understanding of your local and regional market. Use the map on the opposite page to visualise the extent of each catchment.
- The profile also comes with a detailed database containing all of the source indicators. The data and accompanying graphics can be used as input to reports, presentations and other marketing material to assist in the development of a business growth strategy.

### **Cavan County Council**

Cavan County Council is responsible for the delivery of wide range of services including the provision of infrastructural services that are necessary for the development of the physical, economic, social and cultural life of the County. Since the introduction of the Local Government Reform Act 2014, Local Authorities are also the primary driver of social, economic, and community development at local level focusing on supports that generate sustainable enterprise and jobs building a thriving local economy.

### **Local Enterprise Offices (LEOs)**

Established in 2014, the 31 Local Enterprise Offices (LEOs) are the "first stop shop" for anyone seeking information and support on starting or growing a business in Ireland. LEOs are operated on a partnership basis by Enterprise Ireland and the Local Authorities and their parent departments – the Department of Business, Enterprise & Innovation and the Department of Housing, Planning and Local Government.

### **Spatial Insight Solutions**

This profile has been developed by Spatial Insight Solutions - a professional consultancy specialising in spatial analysis (GIS), geo-demographics, data analytics and custom map design. For more information on this report or to discuss other data related queries please contact the team: e: info@spatialinsight.ie

w: www.spatialinsight.ie

## Indicators and Catchments

### **Indicators**

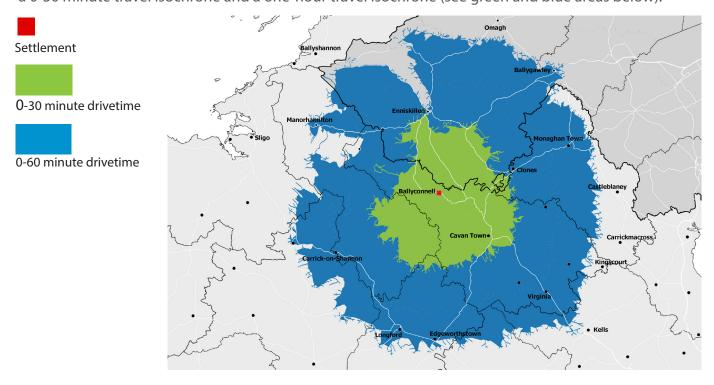
The socio-economic catchment profile (skills audit) is based on six key themes with a series of indicators representing each theme. All data is based on the latest available Census information and incorporates data from both Ireland and Northern Ireland (2016).

Each indicator page highlights the key points and provides three key graphics that illustrate the main data for either the hierarchy of geographies (settlement, 30 and 60 minutes catchment) or for the key indicators within the theme.



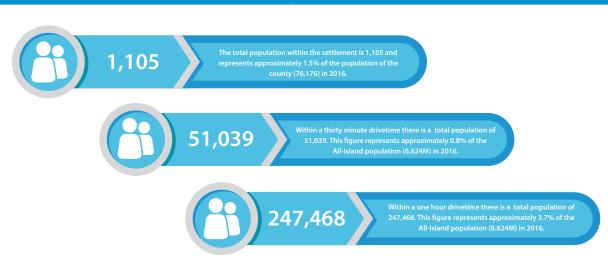
### Geography

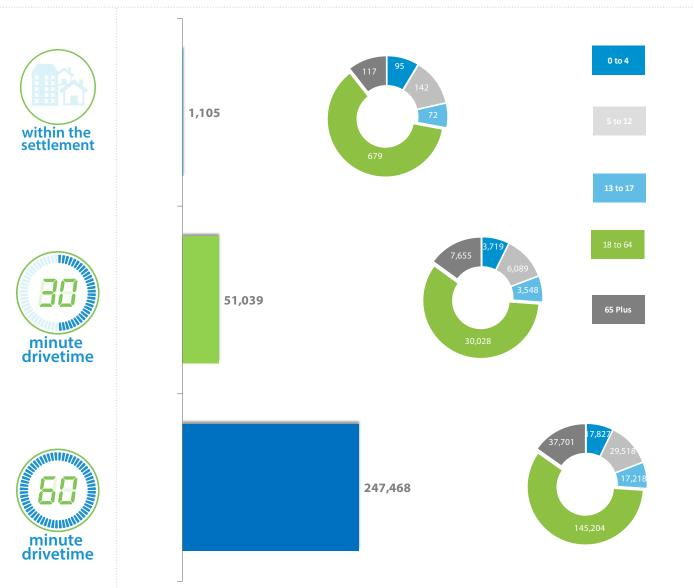
The socio-economic catchment profile is based on two distinct geographies. Firstly, the official settlement boundary for the town (based on Central Statistics Office definition) and secondly, a drive-time isochrone or travel catchment to each settlement. Two isochrones are represented here a 0-30 minute travel isochrone and a one-hour travel isochrone (see green and blue areas below).



Mapping: Contains Irish Public Sector Data (data.gov.ie) licensed under a Creative Commons Attribution 4.0 International (CCBY 4.0) licence. Developed using QGIS and related plug-ins.









## Demography (All-Island) Working Age Population (15 to 64)





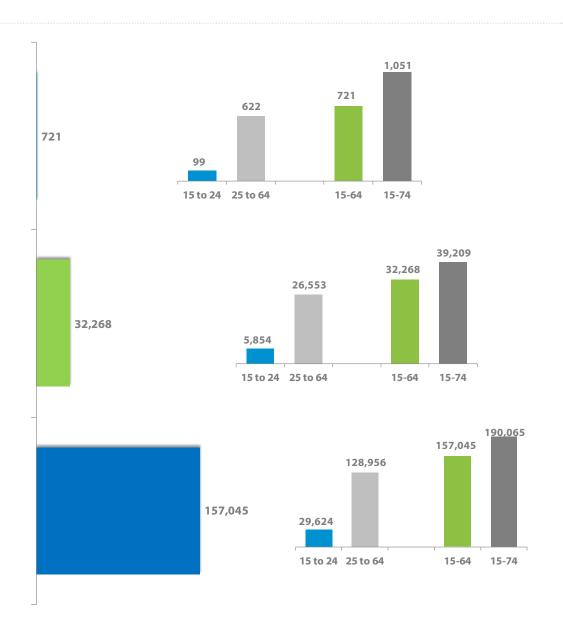


157,045













Within a one hour drivetime from the settlement there are 360 graduates with a PhD. 75 reside within a half hour drive from the settlement.



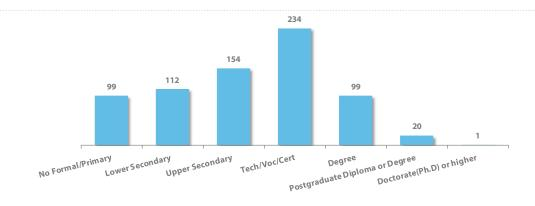
here are 22,887 graduates with a Third Level Degree residing within a one hour drive from the settlement. 26.8% have a PostGrad and 1.6% have a PhD



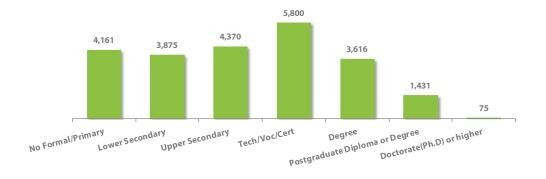
25,398 Trades

Ballyconnell has a high number of people with
Apprenticeships, Technical and Vocational qualification:
residing withn a one hour drive from the settlement.

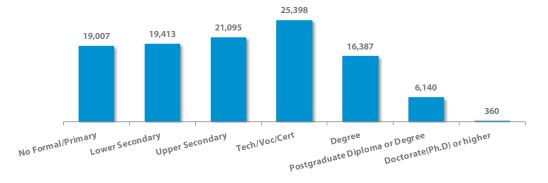














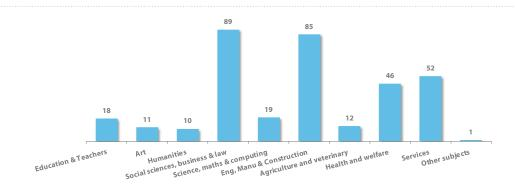




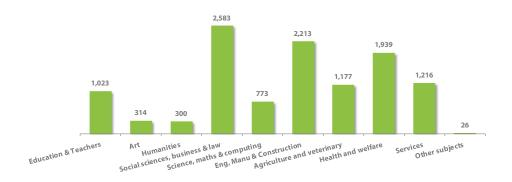


10,246 **Engineering &** 

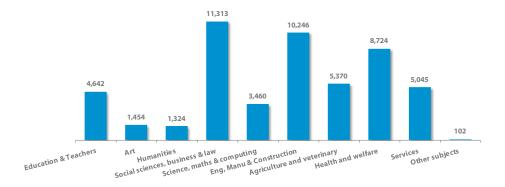














## **Industry & Occupations** Industry of Employment (Rol only)

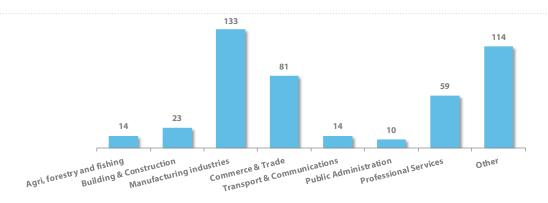




Professional **Services** 



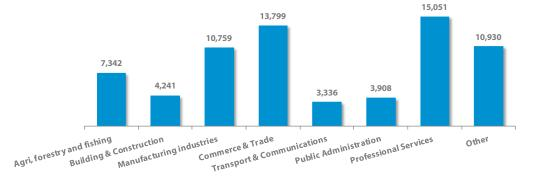














## **Industry & Occupations** Type of Occupation (Rol only)





A total of 10,411 (12.9%) persons classed as 'Professionals' are residing within a one hour drivetime, 2,416 (13.9%) within 30

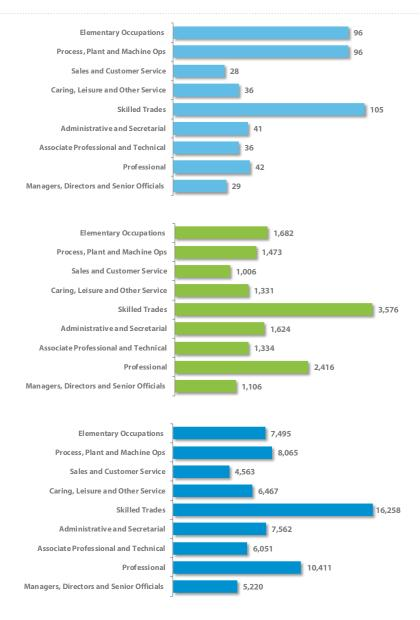


and Technical' are residing within a one hour drivetime, 1,334 (7.7%) within 30 minutes and 36 (6.7%) within the Settlement.











## Demography

## Non-native Language Speakers (Rol only)



389

Within the Settlement a population of 389 are non-native language speakers. This can be broken down into Polish 219 (56.3%), French 7 (1.8%), Lithuanian 54 (13.9%) and Other 109 (28%).



5,508

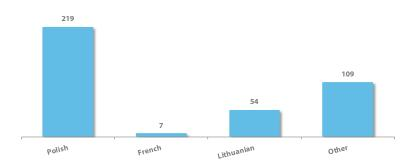
Within a 30 minute drivetime a population of 5,508 are non-native language speakers. This can be broken down into Polish 1,466 (26.6% French 306 (5.6%), Lithuanian 821 (14.9%) and Other 2,915 (52.9%),



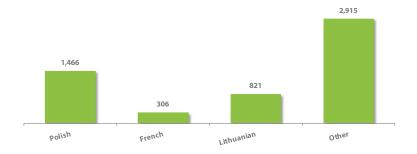
21,880

Within a 60 minute drivetime a population of 21,880 are non-native language speakers. This can be broken down into Polish 5,508 (25.2% French 1,432 (6.5%), Lithuanian 3,949 (18%) and Other 10,991 (50.2%

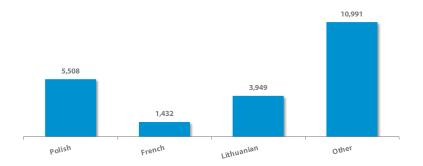














## **Economy Status**

### Labour Force & Non Labour Force (Rol only)



543



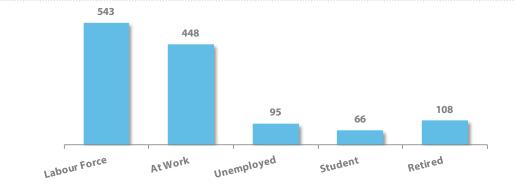
17,673

17,673. This figure represents approximately 0.8% of the labour force of Ireland (2.3M) in 2016.

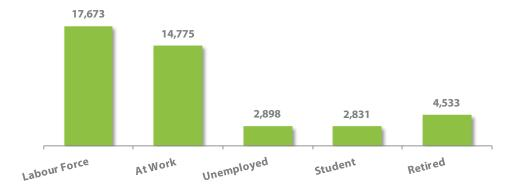


82,099

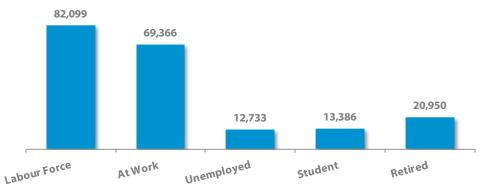














## **Employment and Commuting Flows**Resident Workers and Locally based Jobs

Note: For Commuting Flows and Jobs Profile, the settlement is based on the CSO Settlement boundary and all intersecting Small Areas. This allows for the inclusion of key employers located outside the town boundaries.



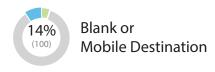
### Where are Ballyconnell resident workers (703) employed?

**Summary of Outbound Flows** 

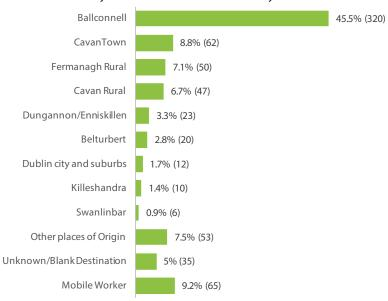








### Destination of Ballyconnell Residents Workers - by Settlement



<sup>\*</sup> Rural denotes destinations within a county that are not within a CSO defined settlement boundary.

### Ballyconnell based Jobs - where do workers come from? (903)



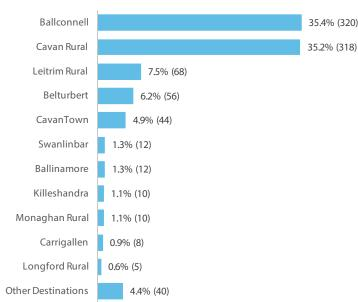
#### Summary of Inbound Flows







### Origin of those employed in Ballyconnell - by Settlement\*



<sup>\*</sup> Rural denotes destinations within a county that are not within a CSO defined settlement boundary



There are 703 people residing in the Ballyconnell settlement area who are classed as being 'At Work'. Of these workers, a total of 46% (320) are employed in Ballyconnell, 22% (157) are employed elsewhere in Cavan, 18% (126) commute out of the county for employment and the remaining 14% (100) are either Mobile workers or have a blank or un-codeable destination.



In total, there are 903 jobs located within the Ballyconnell settlement. Of these, 35% (320) are undertaken by local residents living in Ballyconnell, 51% (458) are undertaken by workers living elsewhere in Cavan county (see Map on following page) and the remaining 14% (125) are undertaken by workers who commute to Ballyconnell from outside the county.



## **Employment and Commuting Flows**

**Profile of Locally based Jobs (Ballyconnell)** 





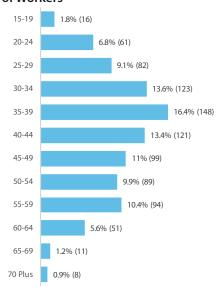
4.4% All Cavan Jobs



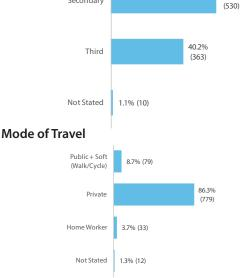
58.7%

+ is an importer of workers - is an exporter of workers

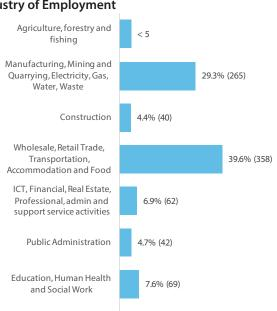
### **Age Profile of Workers**



### **Education Completed**

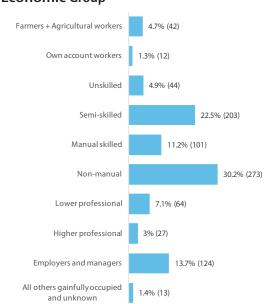


### **Industry of Employment**



2.7% (24)

### Socio-Economic Group





According to POWCAR 2016, there are 903 jobs based in Ballyconnell. This accounts for 4.4% of all jobs based in the county. Although 40% of the resident workers in Ballyconnell are employed elsewhere (see previous page), Ballyconnell is the employment destination for 583 workers from outside the settlement. The town is a net importer of jobs (+200).



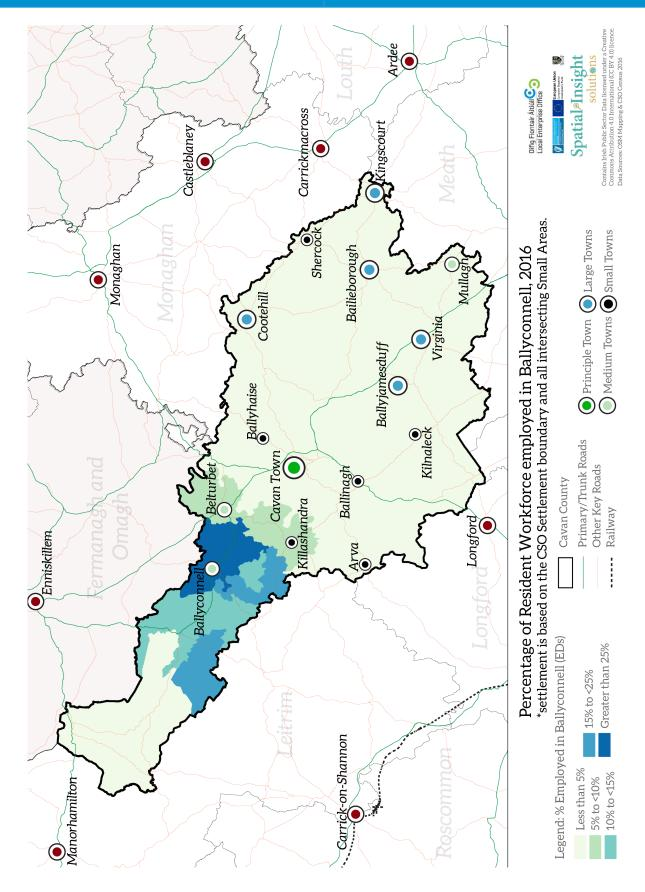
Other Service Activities

The above graphics provide a detailed socio-economic (skills audit) of all those who are employed within Ballyconnell (903). The graphics provide detail on the age of the local workforce, gender, industry of employment, socio-economic group, quality of education and mode of travel.



## Commuting

## **Commuter Flows to Ballyconnell**



### Notes

