

Cavan



...Belturbet

County Cavan Catchment Profile Key Data for Enterprise Strategy





About this Report

- Each profile provides detailed information and indicators on a series of themes such as demographics, industry, housing and transport. Browse through the profile to get a better understanding of your local and regional market. Use the map on the opposite page to visualise the extent of each catchment.
- The profile also comes with a detailed database containing all of the source indicators. The data and accompanying graphics can be used as input to reports, presentations and other marketing material to assist in the development of a business growth strategy.

Cavan County Council

Cavan County Council is responsible for the delivery of wide range of services including the provision of infrastructural services that are necessary for the development of the physical, economic, social and cultural life of the County. Since the introduction of the Local Government Reform Act 2014, Local Authorities are also the primary driver of social, economic, and community development at local level focusing on supports that generate sustainable enterprise and jobs building a thriving local economy.

Local Enterprise Offices (LEOs)

Established in 2014, the 31 Local Enterprise Offices (LEOs) are the "first stop shop" for anyone seeking information and support on starting or growing a business in Ireland. LEOs are operated on a partnership basis by Enterprise Ireland and the Local Authorities and their parent departments – the Department of Business, Enterprise & Innovation and the Department of Housing, Planning and Local Government.

Spatial Insight Solutions

This profile has been developed by Spatial Insight Solutions - a professional consultancy specialising in spatial analysis (GIS), geo-demographics, data analytics and custom map design. For more information on this report or to discuss other data related queries please contact the team: e: info@spatialinsight.ie w: www.spatialinsight.ie

Indicators and Catchments

Indicators

The socio-economic catchment profile (skills audit) is based on six key themes with a series of indicators representing each theme. All data is based on the latest available Census information and incorporates data from both Ireland and Northern Ireland (2016).

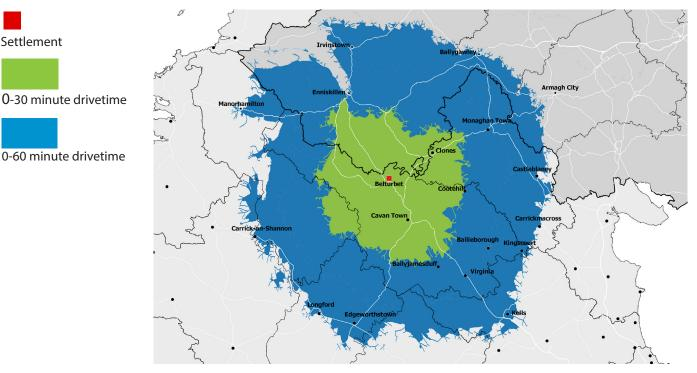
Each indicator page highlights the key points and provides three key graphics that illustrate the main data for either the hierarchy of geographies (settlement, 30 and 60 minutes catchment) or for the key indicators within the theme.



Geography

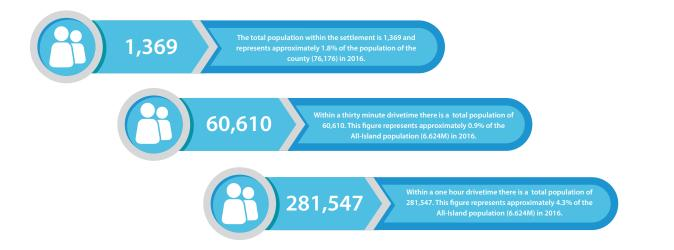
Settlement

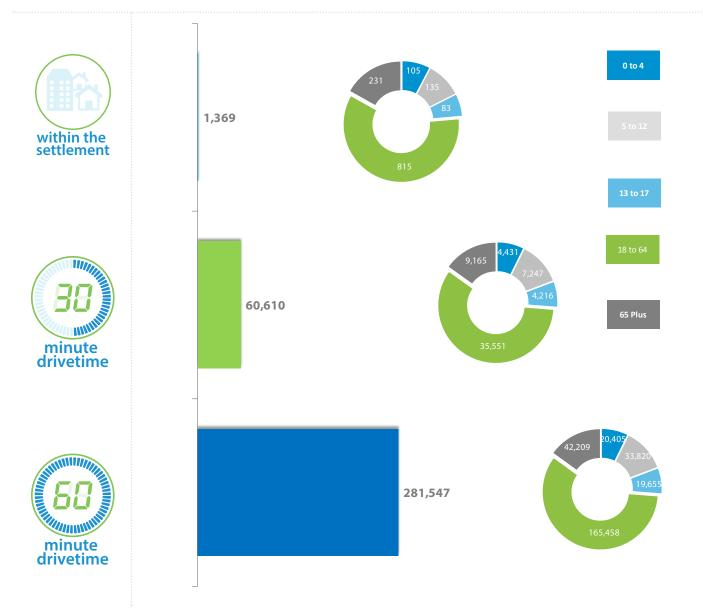
The socio-economic catchment profile is based on two distinct geographies. Firstly, the official settlement boundary for the town (based on Central Statistics Office definition) and secondly, a drive-time isochrone or travel catchment to each settlement. Two isochrones are represented here a 0-30 minute travel isochrone and a one-hour travel isochrone (see green and blue areas below).



Mapping: Contains Irish Public Sector Data (data.gov.ie) licensed under a Creative Commons Attribution 4.0 International (CCBY 4.0) licence. Developed using QGIS and related plug-ins.

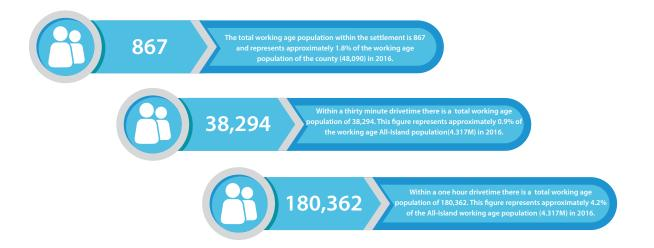
Demography (All-Island) Total Population

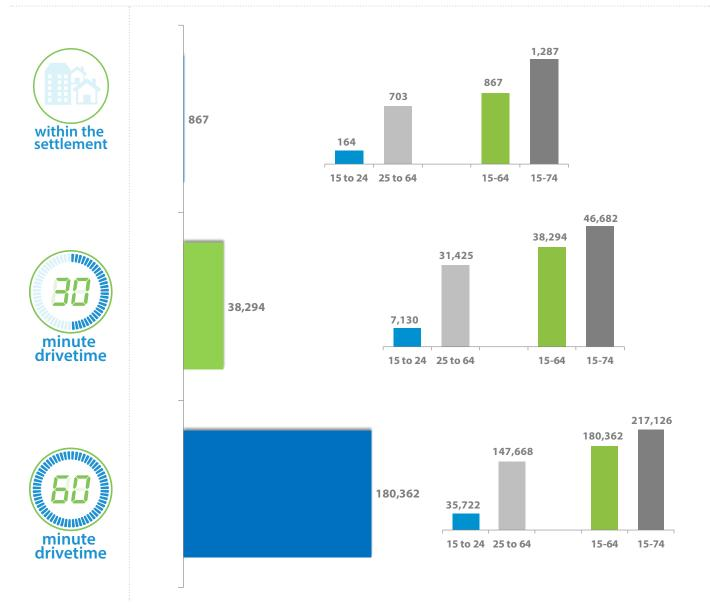




4 | County Cavan Catchment Profile - Belturbet

Demography (All-Island) Working Age Population (15 to 64)






County Cavan Catchment Profile - Belturbet | 5



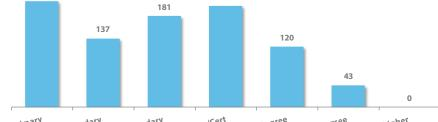
211





minute

drivetime

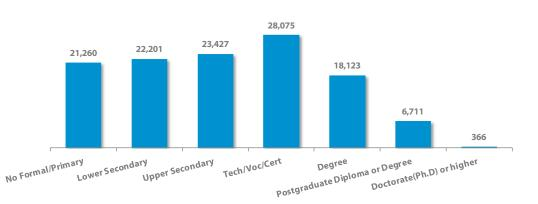


201

No Formal/Primary Lower Secondary Upper Secondary Tech/Voc/Cert Degree Degree




No Formal/Primary Lower Secondary Upper Secondary Tech/Voc/Cert Tech/Voc/Cert Degree Degree Degree Degree Doctorate(Ph.D) or higher





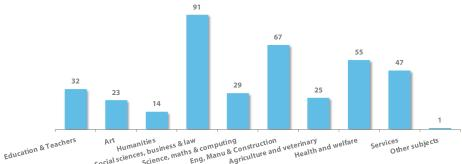




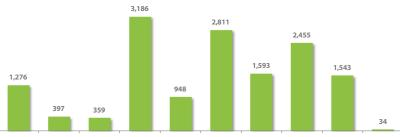


minute

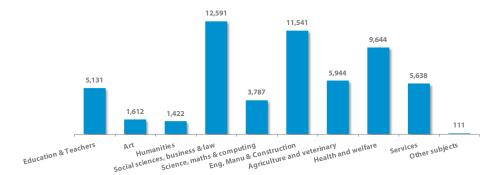
drivetime



Art Humanities Humanities & law Social sciences, business & law Social sciences, maths & computing Science, maths & computing Health and welfare Health and welfare Services Other subjects

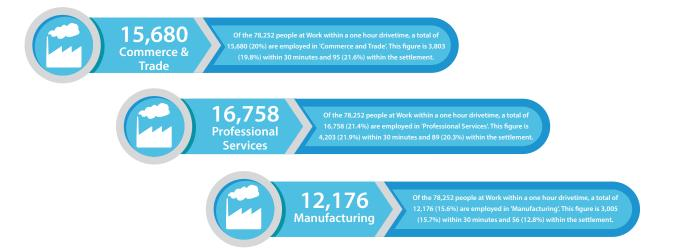


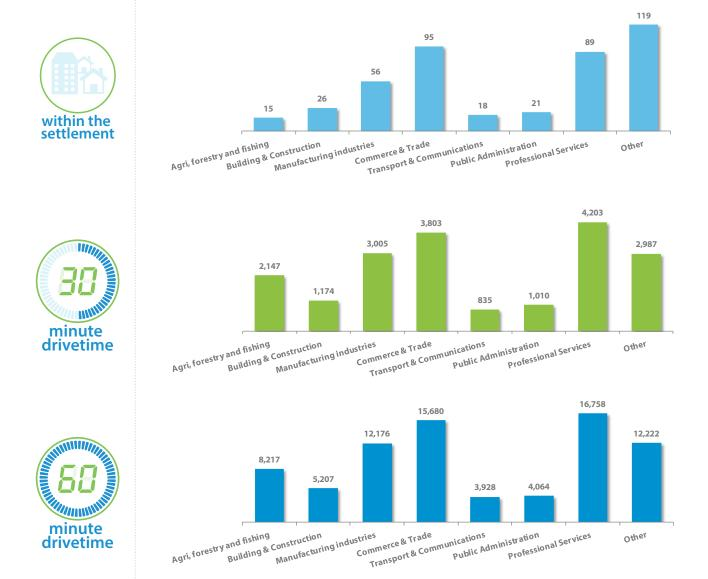
Education & Teachers Art Humanities Humanities, business & law Social sciences, maths & computing Social science, maths & computing Social science, maths & computing Health and welfare Services Other subjects





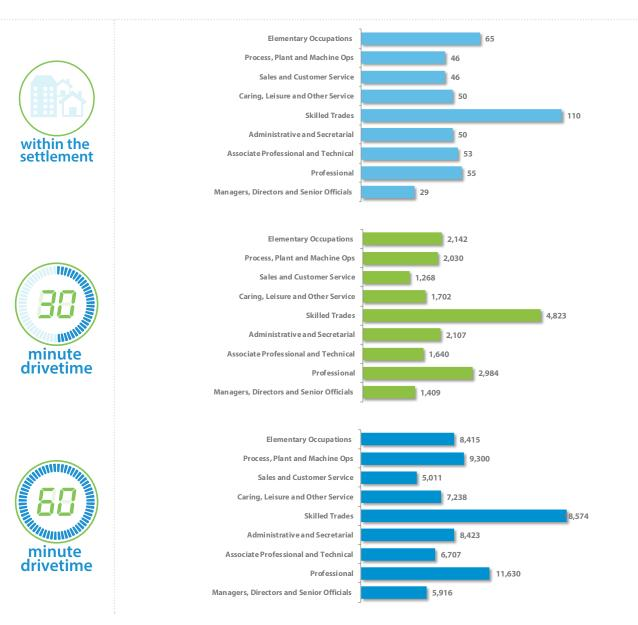
Industry & Occupations Industry of Employment (Rol only)





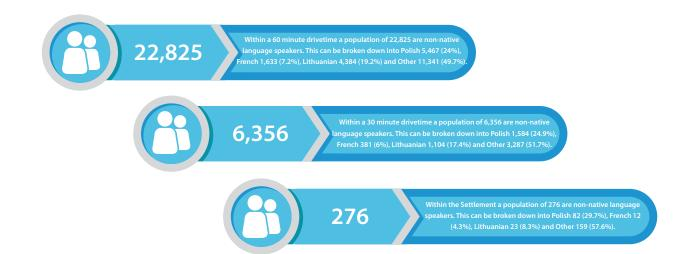
Industry & Occupations Type of Occupation (Rol only)

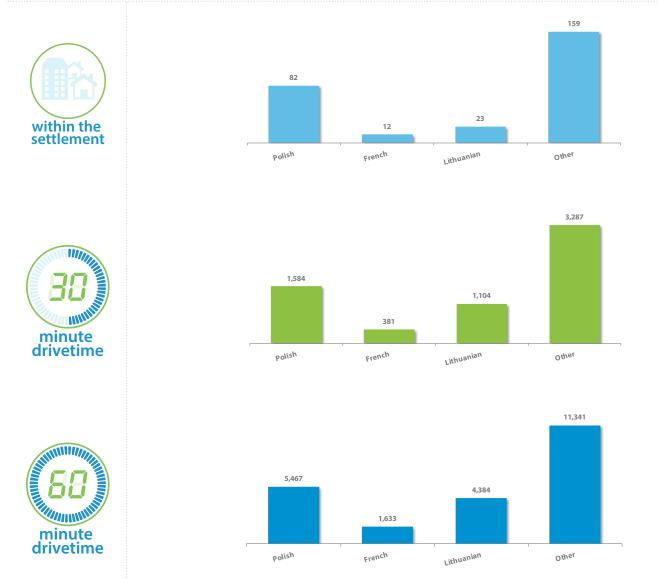




County Cavan Catchment Profile - Belturbet | 9

Demography Non-native Language Speakers (Rol only)

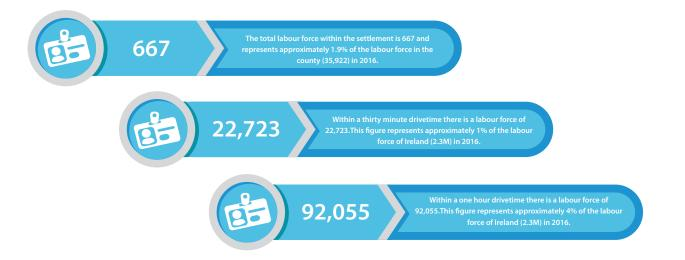




10 | County Cavan Catchment Profile - Belturbet

Economy Status

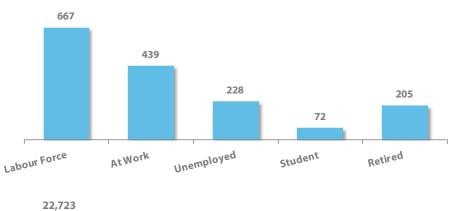
Labour Force & Non Labour Force (Rol only)

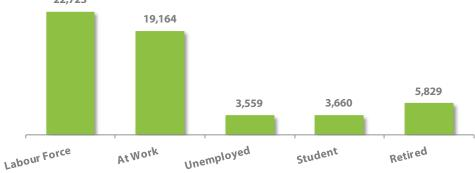


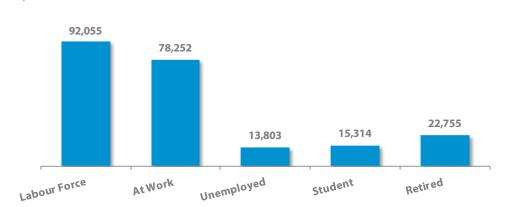








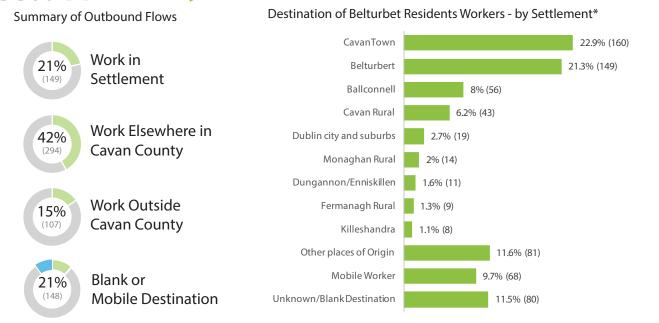




Employment and Commuting Flows Resident Workers and Locally based Jobs

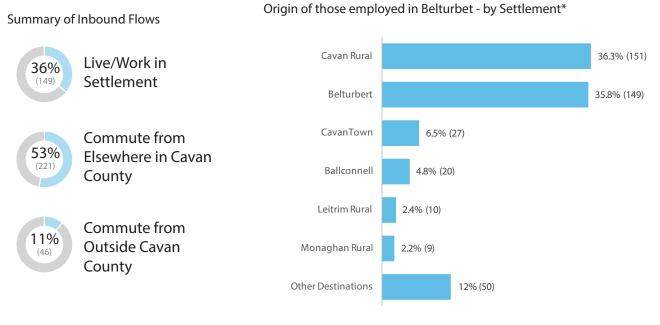
Note: For Commuting Flows and Jobs Profiles, the settlement is based on the CSO Settlement boundary and all intersecting Small Areas. This allows for the inclusion of key employers located outside the town boundaries.

Where are Belturbet resident workers (698) employed?



* Rural denotes destinations within a county that are not within a CSO defined settlement boundary.

Belturbet based Jobs - where do workers come from? (416)



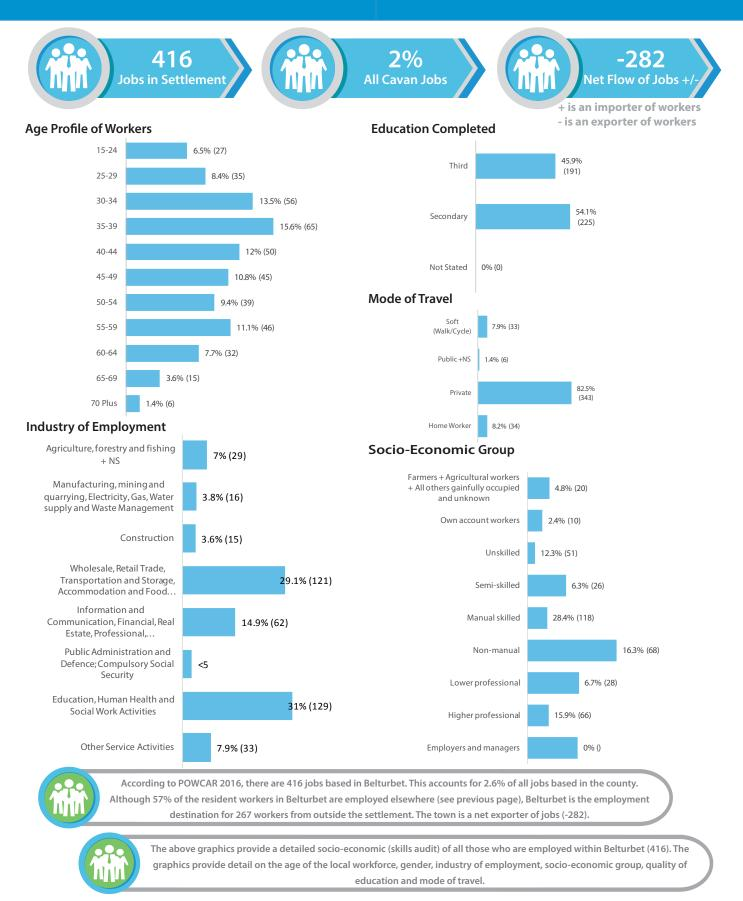
* Rural denotes destinations within a county that are not within a CSO defined settlement boundary.

There are 698 people residing in the Belturbet settlement area who are classed as being 'At Work'. Of these workers, a total of 21% (149) are employed in Belturbet, 42% (294) are employed elsewhere in Cavan, 15% (107) commute out of the county for employment and the remaining 21% (148) are either Mobile workers or have a blank or un-codeable destination.

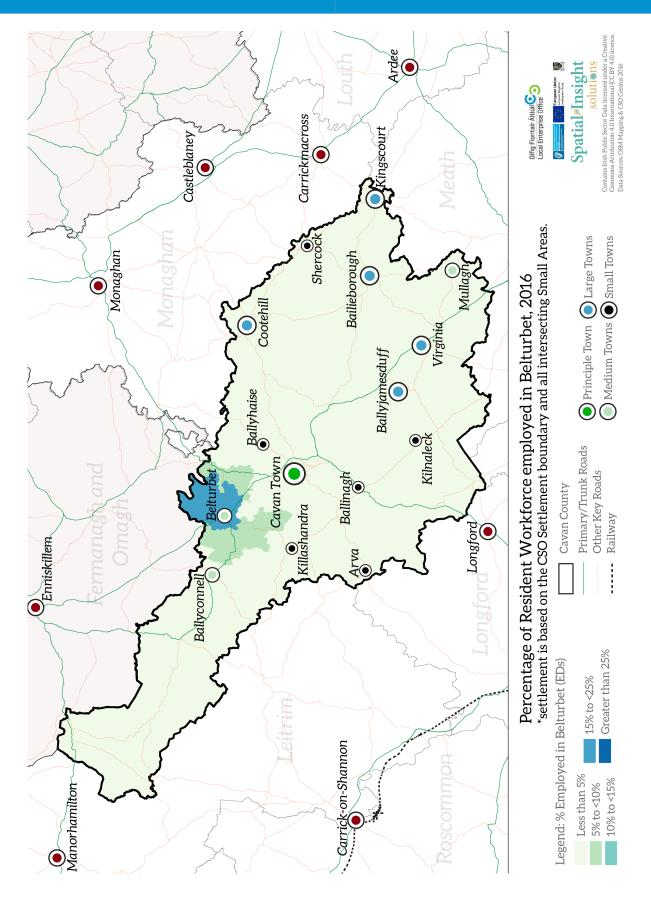
In total, there are 416 jobs located within the Belturbet settlement. Of these, 36% (149) are undertaken by local residents living in Belturbet, 53% (221) are undertaken by workers living elsewhere in Cavan county (see Map on following page) and the remaining 11% (46) are undertaken by workers who commute to Belturbet from outside the county.

12 | County Cavan Catchment Profile - Belturbet

Employment and Commuting Flows Profile of Locally based Jobs (Belturbet)



Commuting Commuter Flows to Belturbet



Notes