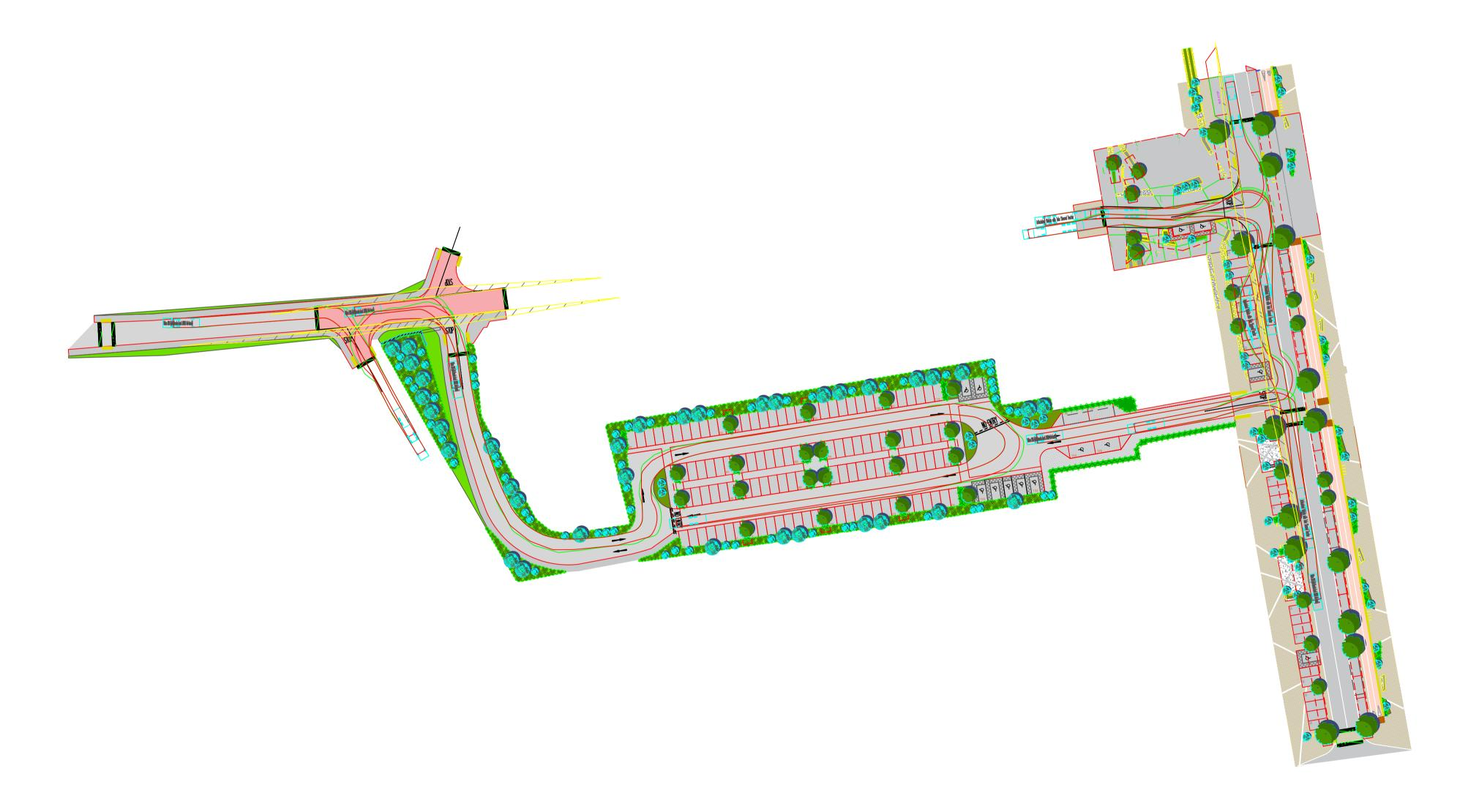


© Ordnance Survey Ireland. All rights reserved.



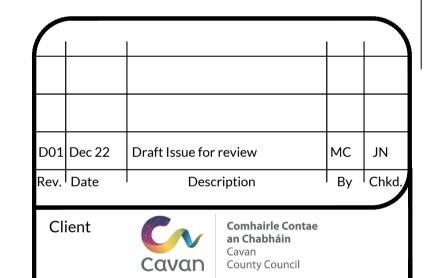
ALL MATERIALS AND FINISHES SHOWN ARE SUBJECT TO FURTHER DETAILED DESIGN

#### NOTES:

1. FIGURED DIMENSIONS ONLY TO BE TAKEN FROM THIS DRAWING

2. ALL DRAWINGS TO BE CHECKED BY THE CONTRACTOR

- N SIIE
- ENGINEER TO BE INFORMED BY THE CONTRACTOR OF ANY DISCREPANCIES BEFORE ANY WORKS COMMENCES
- ALL LEVELS SHOWN RELATE TO ORDNANCE SURVEY DATUM AT MALIN HEAD, THE GEOGRAPHIC COORDINATE SYSTEM IS TO IRISH TRANSVERSE MERCATOR (ITM)

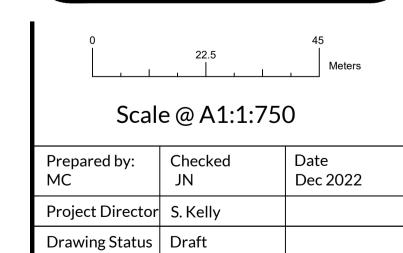


Project

Kingscourt Public Realm Enhancement Scheme

Title

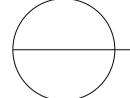
Vehhicle Tracking and Sightlines
Sheet 1 of 10



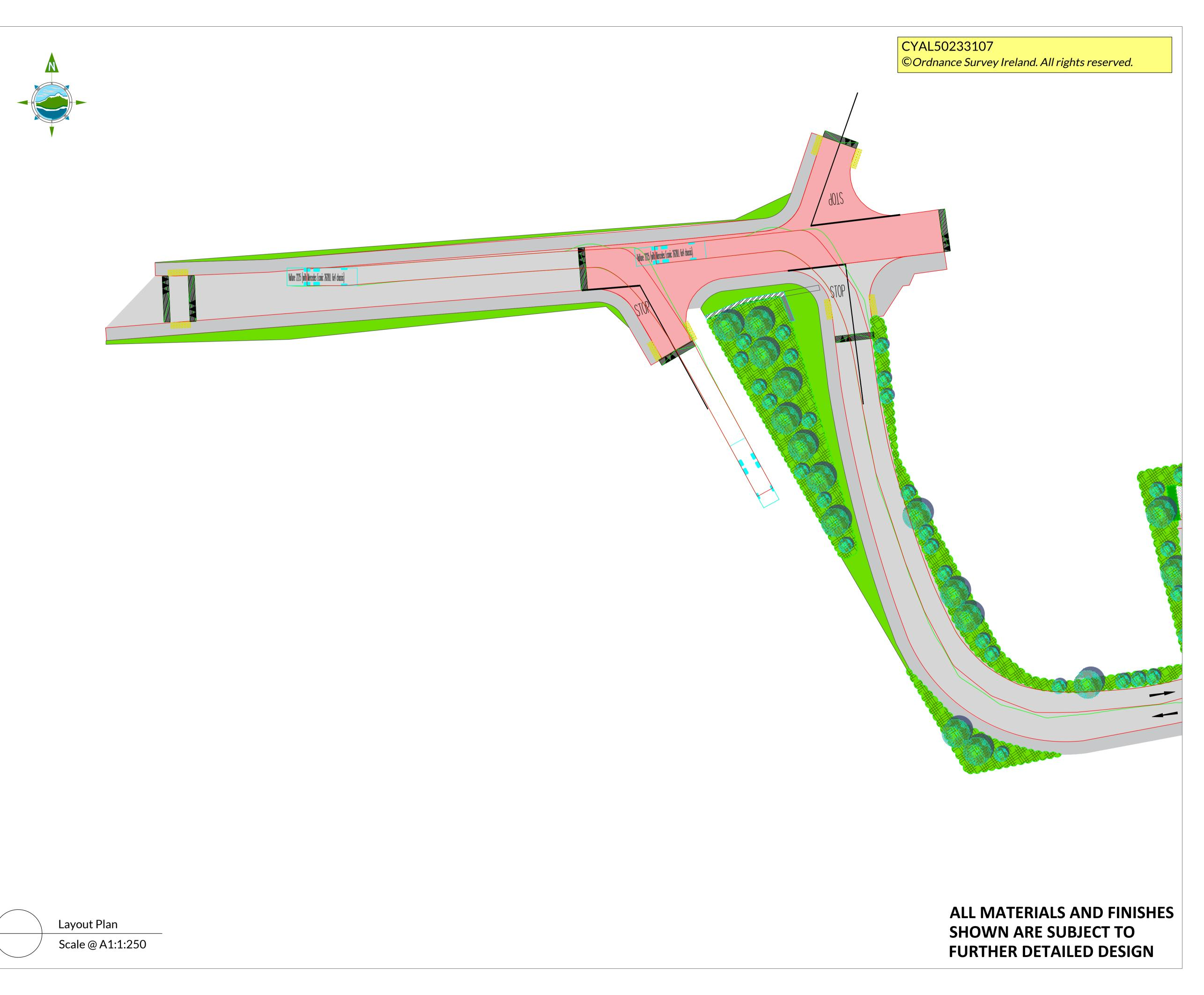


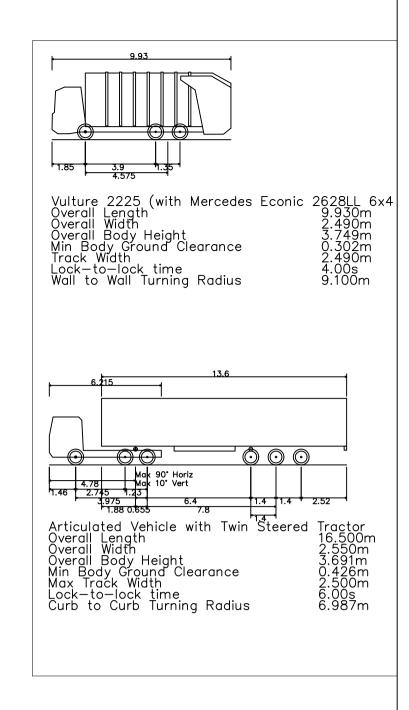
OBIN Consulting Engineers will not be liable for any use of this document for ny purpose other than that for which it was originally prepared and provided. Except where specifically and explicitly agreed in writing by TOBIN Consulting Engineers, as opyright holder, no part of this document may be reproduced or transmitted in any form nd this document shall not be relied upon by any third party for any purpose.

Drawing No. 11257 - 2000 D01



Layout Plan Scale @ A1:1:750





1. FIGURED DIMENSIONS ONLY TO BE TAKEN FROM THIS DRAWING

JN 311E

2. ALL DRAWINGS TO BE CHECKED BY THE CONTRACTOR


ENGINEER TO BE INFORMED BY THE CONTRACTOR OF ANY DISCREPANCIES BEFORE ANY WORKS COMMENCES

ALL LEVELS SHOWN RELATE TO ORDNANCE SURVEY DATUM AT MALIN HEAD, THE GEOGRAPHIC COORDINATE SYSTEM IS TO IRISH TRANSVERSE MERCATOR (ITM)

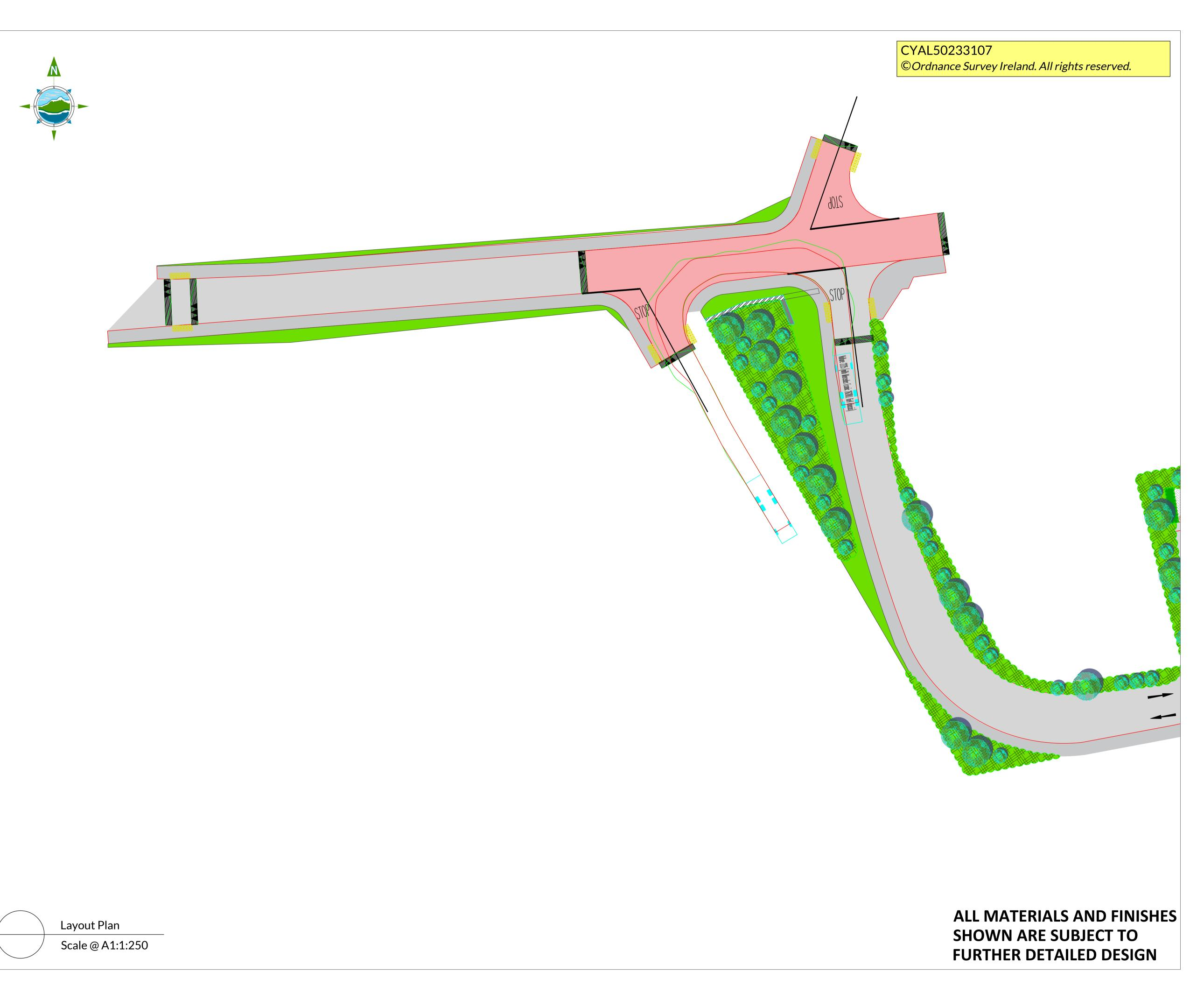


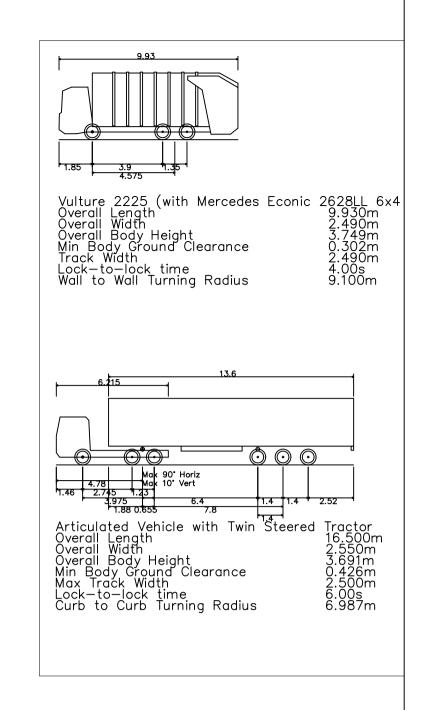
Scheme

Vehhicle Tracking and Sightlines Sheet 2 of 10



Drawing No. 11257 - 2001 D01






1. FIGURED DIMENSIONS ONLY TO BE TAKEN FROM THIS

ON SITE

2. ALL DRAWINGS TO BE CHECKED BY THE CONTRACTOR

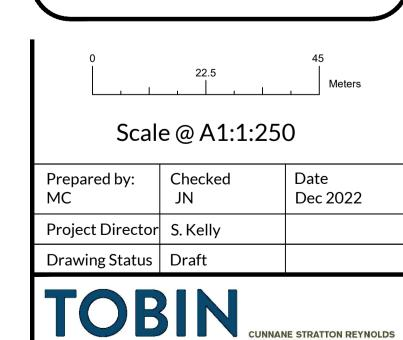
ENGINEER TO BE INFORMED BY THE CONTRACTOR OF ANY DISCREPANCIES BEFORE ANY WORKS COMMENCES

ALL LEVELS SHOWN RELATE TO ORDNANCE SURVEY DATUM AT MALIN HEAD, THE GEOGRAPHIC COORDINATE SYSTEM IS TO IRISH TRANSVERSE MERCATOR (ITM)



Kingscourt Public Realm Enhancement Scheme

Vehhicle Tracking and Sightlines Sheet 3 of 10

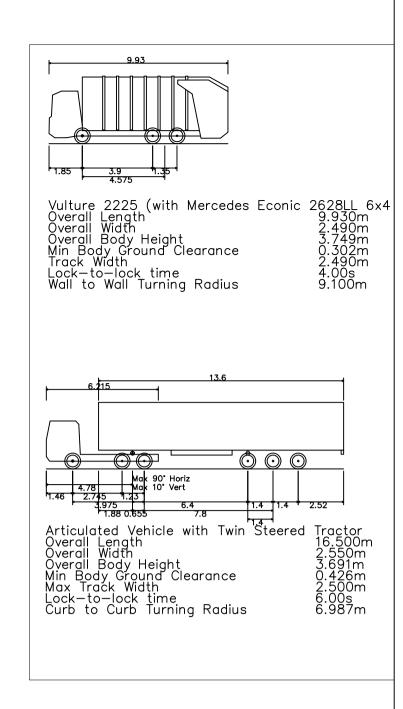




TOBIN Consulting Engineers will not be liable for any use of this document for any purpose other than that for which it was originally prepared and provided. Except where specifically and explicitly agreed in writing by TOBIN Consulting Engineers, as copyright holder, no part of this document may be reproduced or transmitted in any form and this document shall not be relied upon by any third party for any purpose.

Drawing No. 11257 - 2002 D01






1. FIGURED DIMENSIONS ONLY TO BE TAKEN FROM THIS DRAWING

2. ALL DRAWINGS TO BE CHECKED BY THE CONTRACTOR ON SITE

ENGINEER TO BE INFORMED BY THE CONTRACTOR OF ANY DISCREPANCIES BEFORE ANY WORKS COMMENCES


ALL LEVELS SHOWN RELATE TO ORDNANCE SURVEY DATUM AT MALIN HEAD, THE GEOGRAPHIC COORDINATE SYSTEM IS TO IRISH TRANSVERSE MERCATOR (ITM)



Scheme

Ti

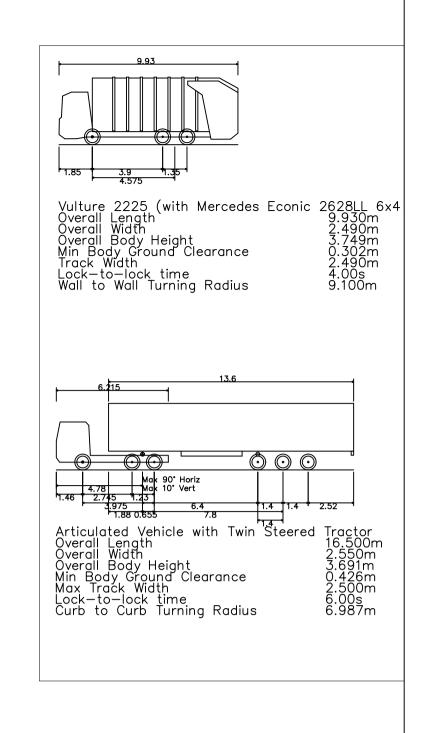
Vehhicle Tracking and Sightlines Sheet 4 of 10





© Ordnance Survey Ireland. All rights reserved.

Vehhicle Sightline Sheet 5 c



### NOTES:

1. FIGURED DIMENSIONS ONLY TO BE TAKEN FROM THIS DRAWING

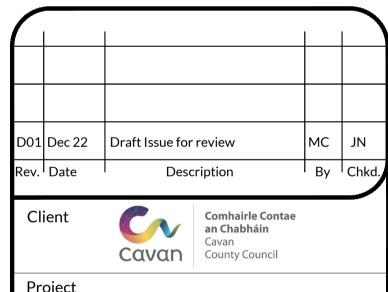
2. ALL DRAWINGS TO BE CHECKED BY THE CONTRACTOR

ON SITE

ENGINEER TO BE INFORMED BY THE CONTRACTOR OF

ANY DISCREPANCIES BEFORE ANY WORKS COMMENCES

ALL LEVELS SHOWN RELATE TO ORDNANCE SURVEY DATUM AT MALIN HEAD, THE GEOGRAPHIC COORDINATE SYSTEM IS TO IRISH TRANSVERSE MERCATOR (ITM)




. . . .

Kingscourt Public Realm Enhancement Scheme

Title

Vehhicle Tracking and Sightlines
Sheet 5 of 10

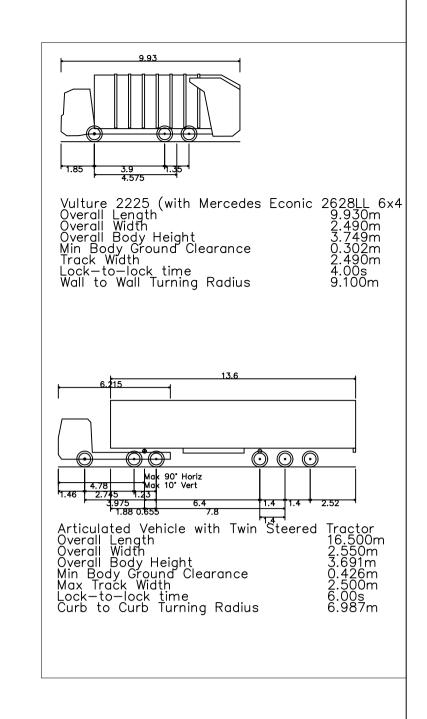


ALL MATERIALS AND FINISHES SHOWN ARE SUBJECT TO FURTHER DETAILED DESIGN



© Ordnance Survey Ireland. All rights reserved.

ALL MATERIALS AND FINISHES SHOWN ARE SUBJECT TO FURTHER DETAILED DESIGN



### NOTES:

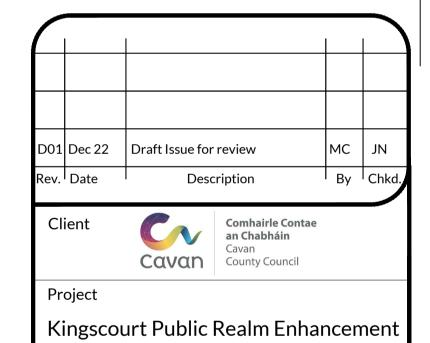
1. FIGURED DIMENSIONS ONLY TO BE TAKEN FROM THIS DRAWING

ON SITE

2. ALL DRAWINGS TO BE CHECKED BY THE CONTRACTOR

ENGINEER TO BE INFORMED BY THE CONTRACTOR OF ANY DISCREPANCIES BEFORE ANY WORKS COMMENCES


ALL LEVELS SHOWN RELATE TO ORDNANCE SURVEY DATUM AT MALIN HEAD, THE GEOGRAPHIC COORDINATE SYSTEM IS TO IRISH TRANSVERSE MERCATOR (ITM)

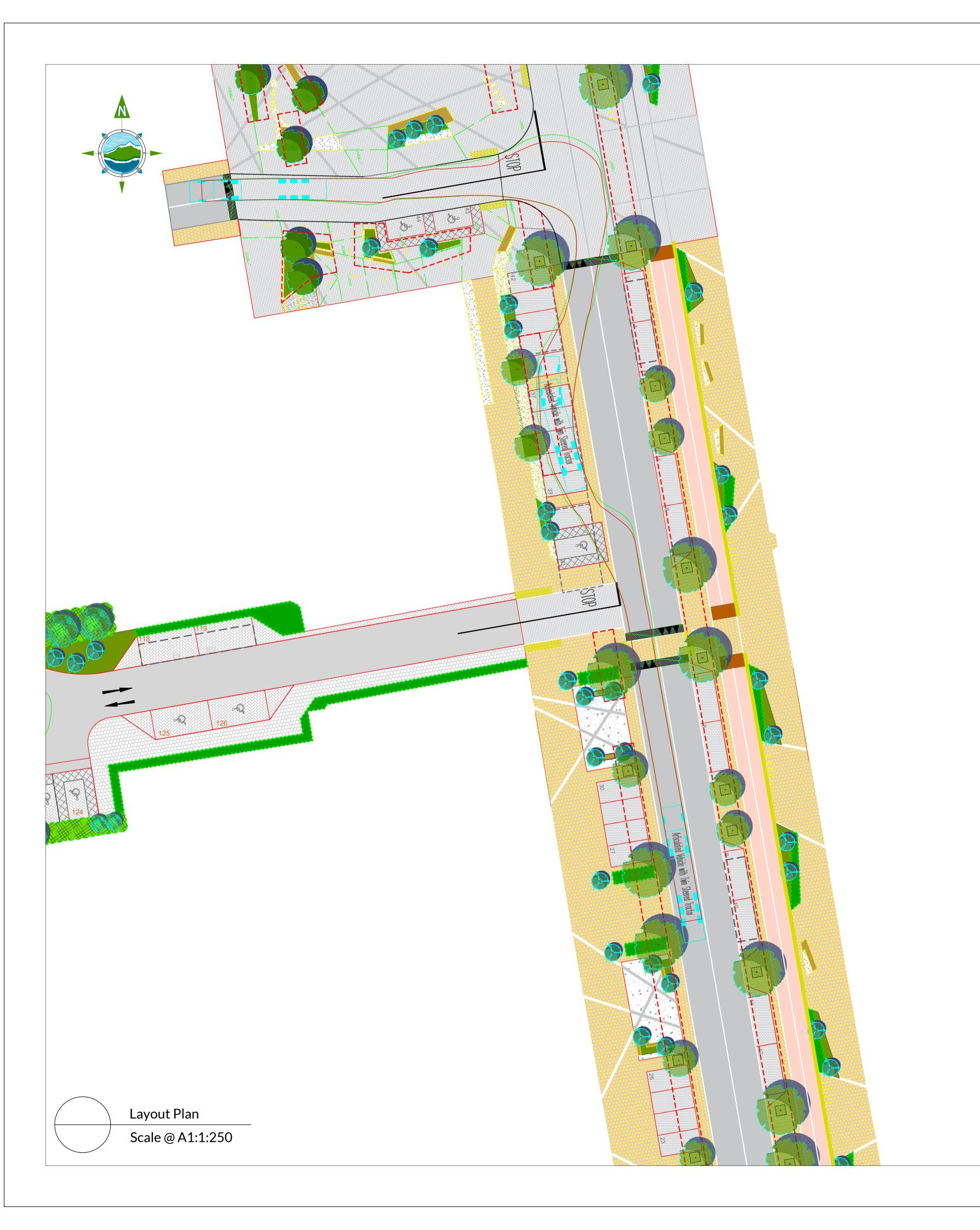


Scheme

11116

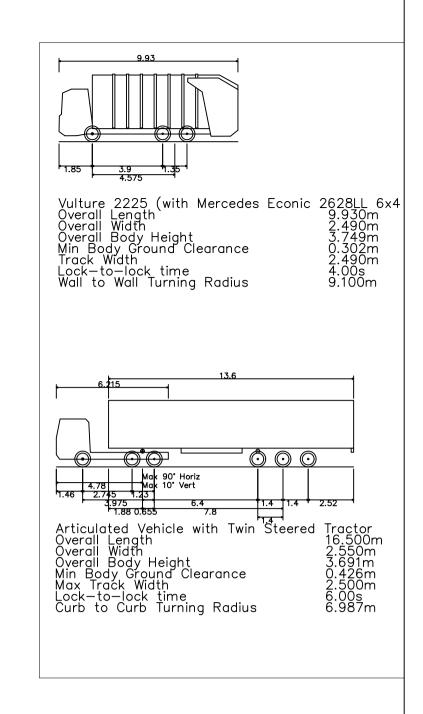
Vehhicle Tracking and Sightlines
Sheet 6 of 10





© Ordnance Survey Ireland. All rights reserved.

ALL MATERIALS AND FINISHES SHOWN ARE SUBJECT TO FURTHER DETAILED DESIGN



### NOTES:

1. FIGURED DIMENSIONS ONLY TO BE TAKEN FROM THIS DRAWING

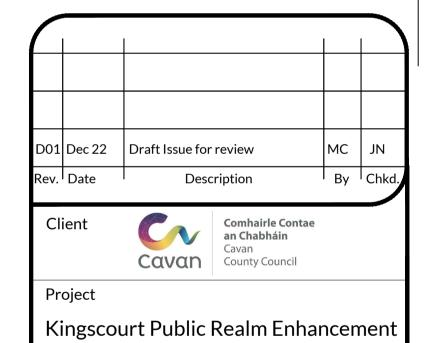
ON SITE

ENGINEER TO BE INFORMED BY THE CONTRACTOR OF

2. ALL DRAWINGS TO BE CHECKED BY THE CONTRACTOR

ANY DISCREPANCIES BEFORE ANY WORKS COMMENCES


ALL LEVELS SHOWN RELATE TO ORDNANCE SURVEY DATUM AT MALIN HEAD, THE GEOGRAPHIC COORDINATE SYSTEM IS TO IRISH TRANSVERSE MERCATOR (ITM)



Title
Vehhicle Tracking and

Sightlines Sheet 7 of 10

Scheme



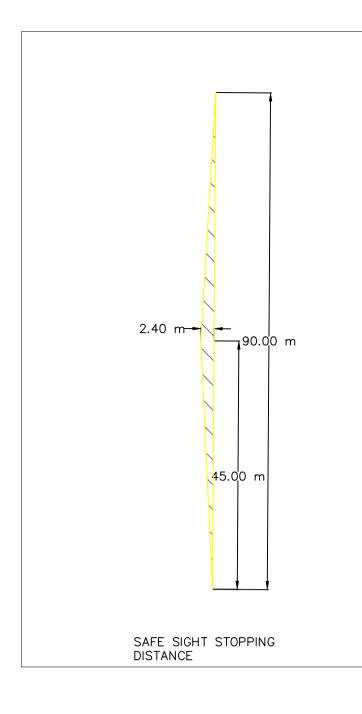
TOBIN Consulting Engineers will not be liable for any use of this document for any purpose other than that for which it was originally prepared and provided. Except where specifically and explicitly agreed in writing by TOBIN Consulting Engineers, as copyright holder, no part of this document may be reproduced or transmitted in any for and this document shall not be relied upon by any third party for any purpose.

Drawing No. 11257 - 2006 D01



© Ordnance Survey Ireland. All rights reserved.

ALL MATERIALS AND FINISHES **SHOWN ARE SUBJECT TO FURTHER DETAILED DESIGN** 




## NOTES:

- 1. FIGURED DIMENSIONS ONLY TO BE TAKEN FROM THIS
- ON SITE


2. ALL DRAWINGS TO BE CHECKED BY THE CONTRACTOR

- ENGINEER TO BE INFORMED BY THE CONTRACTOR OF ANY DISCREPANCIES BEFORE ANY WORKS COMMENCES
- ALL LEVELS SHOWN RELATE TO ORDNANCE SURVEY DATUM AT MALIN HEAD, THE GEOGRAPHIC COORDINATE SYSTEM IS TO IRISH TRANSVERSE MERCATOR (ITM)



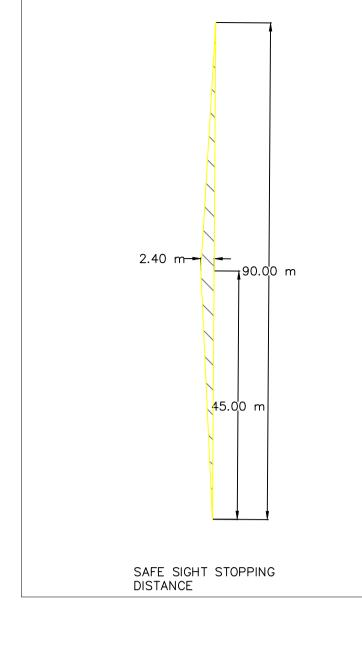
Kingscourt Public Realm Enhancement Scheme

Vehhicle Tracking and Sightlines Sheet 8 of 10





© Ordnance Survey Ireland. All rights reserved.



### NOTES:

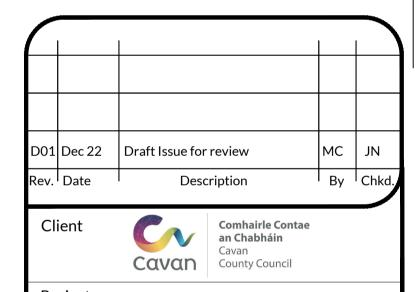
1. FIGURED DIMENSIONS ONLY TO BE TAKEN FROM THIS DRAWING

IN SITE

2. ALL DRAWINGS TO BE CHECKED BY THE CONTRACTOR

ENGINEER TO BE INFORMED BY THE CONTRACTOR OF ANY DISCREPANCIES BEFORE ANY WORKS COMMENCES

ALL LEVELS SHOWN RELATE TO ORDNANCE SURVEY DATUM AT MALIN HEAD, THE GEOGRAPHIC COORDINATE SYSTEM IS TO IRISH TRANSVERSE MERCATOR (ITM)




oject

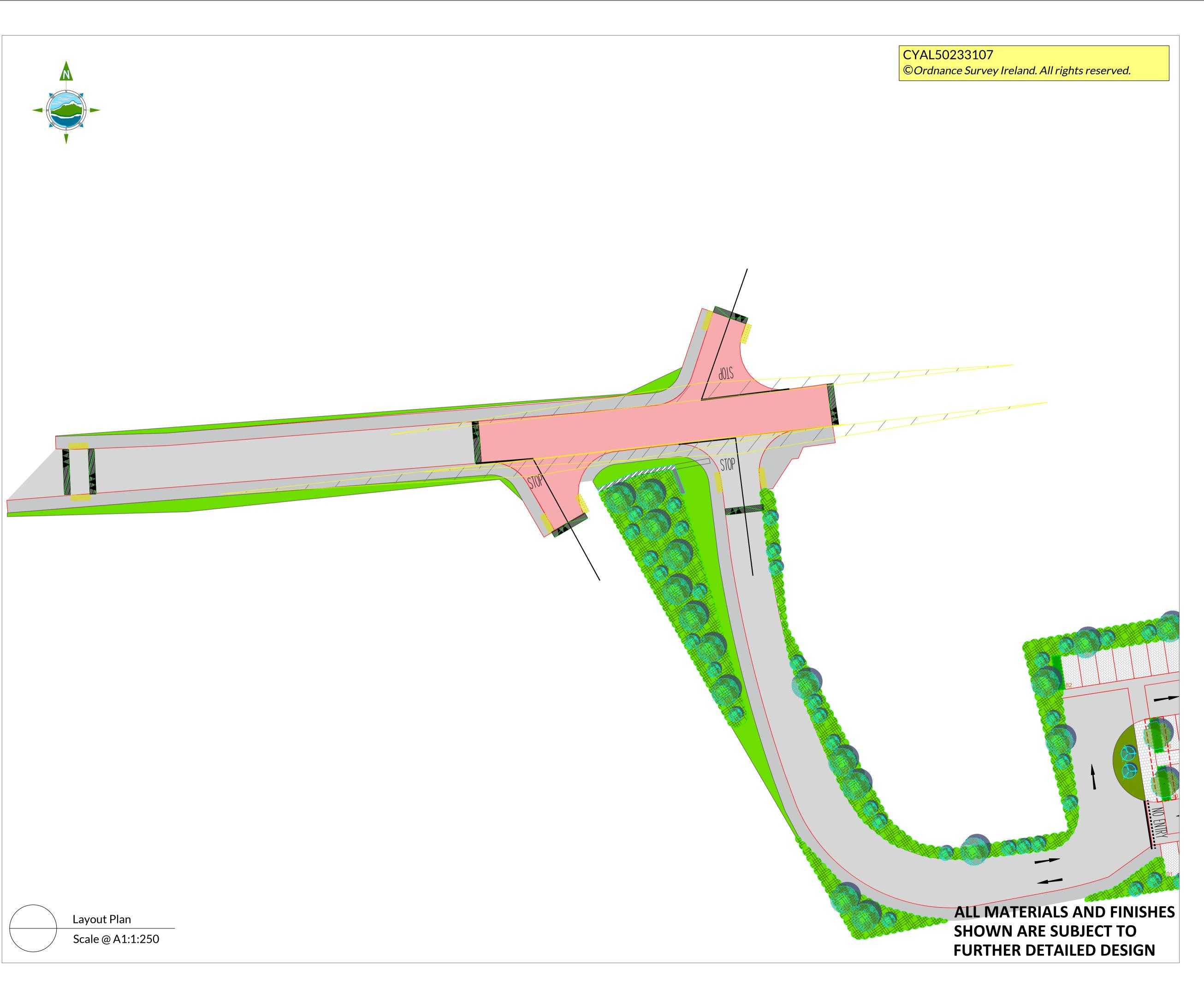
Kingscourt Public Realm Enhancement Scheme

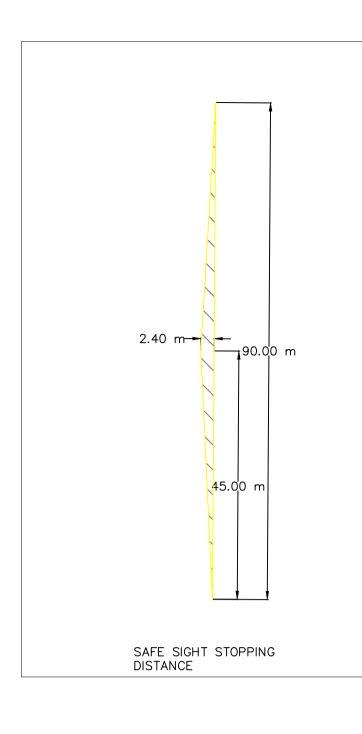
Title

Vehhicle Tracking and Sightlines Sheet 9 of 10



ALL MATERIALS AND FINISHES SHOWN ARE SUBJECT TO FURTHER DETAILED DESIGN





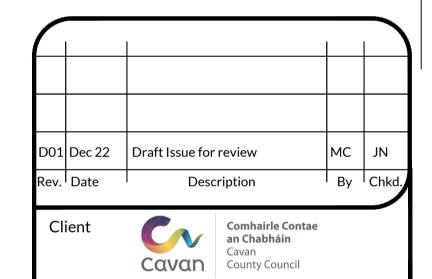
1. FIGURED DIMENSIONS ONLY TO BE TAKEN FROM THIS DRAWING

ON SITE

2. ALL DRAWINGS TO BE CHECKED BY THE CONTRACTOR

ENGINEER TO BE INFORMED BY THE CONTRACTOR OF ANY DISCREPANCIES BEFORE ANY WORKS COMMENCES

ALL LEVELS SHOWN RELATE TO ORDNANCE SURVEY DATUM AT MALIN HEAD, THE GEOGRAPHIC COORDINATE SYSTEM IS TO IRISH TRANSVERSE MERCATOR (ITM)

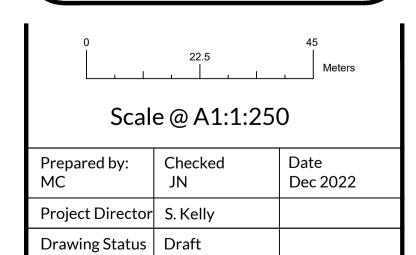


Project

Kingscourt Public Realm Enhancement Scheme

Ti

Vehhicle Tracking and Sightlines
Sheet 10 of 10





DBIN Consulting Engineers will not be liable for any use of this document for ny purpose other than that for which it was originally prepared and provided. Except here specifically and explicitly agreed in writing by TOBIN Consulting Engineers, as pyright holder, no part of this document may be reproduced or transmitted in any form nd this document shall not be relied upon by any third party for any purpose.

Drawing No. 11257 - 2009 D01